

Llywodraeth Cymru Welsh Government

# Wastewater Monitoring in Wales

# **Report Date: 01 December 2022**

Using samples collected up to (unless indicated otherwise): 28 November 2022





HAFREN

DYFRDWY

lechyd Cyhoeddus Cymru Public Health Wales

Dŵr Cymru

Welsh Water



# Contents

Background
Introduction
Methods2
SARS-CoV-2 Quantification
Data Processing and Modelling3
Using this Report4
Alerting Indicators4
Wales Situation Report7
Region 1: Carmarthen Bay and the Gower9
Region 2: Cleddau and Pembrokeshire Coastal Rivers11
Region 3: Clwyd13
Region 4: Conwy15
Region 5: Dee
Region 6: Llŷn and Eryri19
Region 7: Meirionnydd21
Region 8: South East Valleys
Region 9: Tawe to Cadoxton25
Region 10: Teifi and North Ceredigion27
Region 11: Usk
Region 12: Wye
Region 13: Ynys Môn
Region 14: Hafren Dyfrdwy35
Appendix A – Data and Indicators
Site Level Indicators
Appendix B – ONS COVID-19 Infection Survey40
Appendix C – Sewer Catchment Maps41
Acknowledgements
Data Usage51

# Background

### Introduction

In September 2020 Welsh Government began sampling wastewater from 19 Wastewater Treatment Works (WwTW) from across Wales in order to detect the levels of SARS-CoV-2. Since then the programme has undertaken work not only to expand the coverage of the wastewater monitoring but also to improve the testing methodology to make it more representative of the catchments served.

Welsh Government intends to monitor up to 50 WwTW catchments across Wales in order to assist in the early detection of changing viral levels and the potential scale of outbreaks to help inform any public health action taken in the management of the pandemic and beyond.

### Methods

Wastewater-Based Epidemiology (WBE) provides comprehensive public health information at a community level. To achieve this, wastewater samples are collected at the inflow of sewage treatment plants across Wales. The samples are then analysed to determine the levels of specific pathogens, as well as summarising their physico-chemical characteristics. This data is then mapped against known infection rates and other public health indicators at the regional level.

Individuals with COVID-19 shed SARS-CoV-2 genetic material in their faeces in the form of ribonucleic acid (RNA), regardless of whether they have symptoms or not. Measurements quantify the amount of viral RNA present in wastewater alongside the presence of different mutations associated with SARS-CoV-2. This information therefore provides a representative and unbiased snapshot of the level of COVID-19 infection within a community at any point in time. In summary, WBE has the potential to act as key capability to aid in the surveillance and control of COVID-19.

Currently, a mixture of 'composite' and 'spot' samples (each comprising 1 litre of wastewater) are collected from each WwTW 5 times a week, Monday to Friday. Spot samples are taken at the same time each day to capture peak flow, while composite samples are collected over a 24-hour period at 15-minute intervals using automatic sampling machines. Welsh Government currently investigates levels of COVID-19 in wastewater at 47 sites across Wales within the Dŵr Cymru Welsh Water (DCWW) and Hafren Dyfrdwy networks.

### SARS-CoV-2 Quantification

The reported SARS-CoV-2 wastewater data is the concentration of viral gene copies (gc) detected in the wastewater sample. The viral copy number is obtained using an average of measurements from a single N1 nucleocapsid gene.

Samples are collected from the WwTW and transported at 4°C to laboratories on the day of collection. Samples are clarified to remove solid faecal matter and are subject to a PEG (polyethylene glycol) precipitation process. The quantity of a SARS-CoV-2 RNA present in the wastewater sample is then determined using a RT-qPCR (reverse transcriptase quantitative polymerase chain reaction) laboratory method.

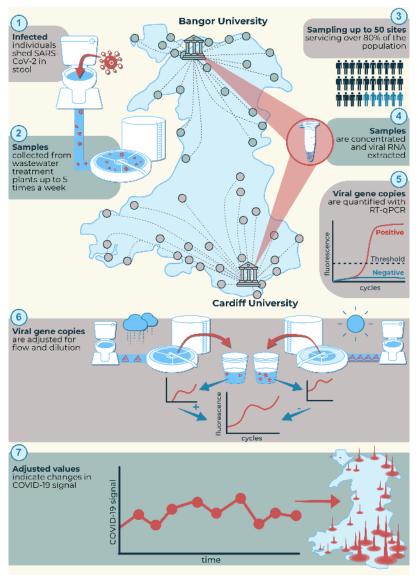


Figure 1 - Process diagram

### Data Processing and Modelling

The total amount of SARS-CoV-2 RNA in the sample is corrected for various factors as a result of the RT-qPCR analysis, giving a raw copy number for each target gene. The data is reported as SARS-CoV-2 gene copies per litre (gc/L).

Most sewers in Wales are combined systems that collect waste waters (domestic, industrial, etc.) and stormwater from flooding and rainfall. As such, the collected wastewater samples vary through time and across WwTW. In particular, a sample's dilution can depend on the amount of rain that day. Each WwTW in Wales services a sewage network of different size and population.

The data is 'normalised' to account for variations in dilution and population. To adjust specifically for dilution, we have developed a method for recovering daily flow that is based on daily measures of flow indicators (Ammonium, Electrical conductivity, Orthophosphate concentrations) and dry weather flow. The serviced population at each wastewater site is estimated using the latest ONS population data for its drainage area. With these measures of daily flow dilution and population, we can then report the SARS-CoV-2 signal as a daily rate of gene copies per 100,000 people (gc/day per 100k). This value is then comparable across all the Welsh catchments. Day-to-day variability is smoothed using weekly averaging of the data.

In addition to normalising the data, the data are also studied for samples that could be deemed as 'outliers' on account of being significantly outside of the range of other recent samples. True outliers are then removed from datasets as they could have a negative impact on the trends observed in the figures produced for this report.

# Using this Report

Wastewater monitoring is a type of environmental monitoring, so it is difficult to model data around local authorities or health boards. Sewer catchments can receive rainfall or environmental sources of water from anywhere within their relevant geography, which follows the topography of the land. Sewer networks are managed around regions that mostly correspond with river drainage basins and it is these management areas that have been chosen for wastewater regional reporting.

For both National and regional rolling averages the population of all catchments is taken into consideration when reporting the signal per 100,000 people. For example, in Region 4 there are two catchments: one with a population of approximately 400 and the other with a population of approximately 67,100. Individual catchment populations are detailed in Appendix A.

All data relating to wastewater signal (SARS-CoV-2 gc/day per 100k) is represented as an exponential figure ( $x10^{12}$ ) where  $1x10^{12} = 1,000,000,000,000$  unless otherwise stated. The report uses a mixture of line graphs and spark charts; both are based on 10 day rolling averages.

Maps of individual sewer catchments are located in the appendix of this report. Each section of the report contains a map that represents the area that is covered by the region.

Each regional summary is given in the format:

- The trend within the region for the previous four weeks
- The trend within the region compared to the previous week
- Any indicators triggered for the region
- Any inconsistencies or issues in the region

To allow for noise in wastewater signal we only record changes greater than 10% to be decreases or increases.

Any questions on the report, or the Welsh Government Wastewater Programme, can be sent to wastewater@gov.wales.

### **Alerting Indicators**

To highlight potentially concerning changes in wastewater signal, the three following types of alerting indicators are assessed once a week, based on the viral load (gc/day per 100k) measured. The indicator table in the National situation report indicates the number of sites within those regions that have triggered the indicators:

- 1. The **High Signal Level** indicator highlights the catchment areas where the viral load is high. It corresponds to a situation where the viral loads exceed half of the highest weekly average recorded in the previous 6 months.
- 2. The **Rapid Increase** indicator highlights the catchment areas where the viral loads have rapidly increased for the last week compared to the previous week. It corresponds to a situation where the weekly average of the viral load has increased by at least 100% since the previous week.
- 3. The **Increasing Signal Level** indicator highlights the catchment areas where the viral loads are showing signs of continuous increase. It corresponds to a situation where the weekly average of the viral load has increased since the previous week for at least 3 weeks in a row.

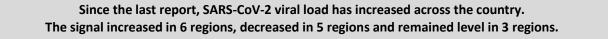
'0' corresponds to no alerts present for the region or site, whilst '-' represents no data being available.

To assist in locating which region is relevant for a particular Health Board or Local Authority they are broken down in the tables below.

Betsi Cadwaladr University Health Board	Region 3: Clwyd Region 4: Conwy Region 5: Dee Region 6: Llŷn and Eryri Region 7: Meirionnydd Region 13: Ynys Môn
Hywel Dda University Health Board	Region 1: Carmarthen Bay and the Gower Region 2: Cleddau and Pembrokeshire Coastal Rivers Region 7: Meirionnydd Region 10: Teifi and North Ceredigion
Powys Teaching Health Board	Region 7: Meirionnydd Region 12: Wye Region 14: Hafren Dyfrdwy
Swansea Bay University Health Board	Region 1: Carmarthen Bay and the Gower Region 9: Tawe to Cadoxton
Cwm Taf University Health Board	Region 8: South East Valleys Region 9: Tawe to Cadoxton Region 11: Usk
Cardiff & Vale University Health Board	Region 8: South East Valleys Region 9: Tawe to Cadoxton
Aneurin Bevan University Health Board	Region 12: Wye Region 8: South East Valleys Region 11: Usk

Internal Ovent County Borough CouncilRegion 9: Tawe to CadoxtonCaerphilly County Borough CouncilRegion 9: Tawe to CadoxtonCaerphilly County Borough CouncilRegion 10: Teifi and North CeredigionCeredigion County of SwanseaRegion 10: Teifi and North CeredigionCity and County of SwanseaRegion 10: Teifi and North CeredigionCity of Cardiff CouncilRegion 9: Tawe to CadoxtonCity of Cardiff CouncilRegion 3: ClwydRegion 3: ClwydRegion 3: ClwydRegion 5: DeeRegion 5: DeeDenbighshire County CouncilRegion 5: DeeFlintshire County CouncilRegion 5: DeeGwynedd CouncilRegion 7: MeirionnyddSte of Anglesey County CouncilRegion 7: MeirionnyddIsle of Anglesey County CouncilRegion 7: MeirionnyddNerthyr Tydfil Countyl Borough CouncilRegion 7: MeirionnyddNewport City CouncilRegion 7: MeirionnyddNewport City CouncilRegion 11: UskRegion 7: MeirionnyddRegion 11: UskPembrokeshire County CouncilRegion 2: Cleddau and Pembrokeshire Coastal RiversRegion 11: UskRegion 12: WyeNewport City CouncilRegion 12: WyeRegion 12: UsyRegion 11: UskRegion 11: UskRegion 12: WyeRegion 12: WeeRegion 11: UskRegion 12: WeeRegion 11: UskRegion 12: WeeRegion 11: UskRegion 12: WeeRegion 11: UskRegion 11: UskRegion 11: UskRegion 12: WeeRegion 11: UskRegion 12: WeeRegion 11:	Blaenau Gwent County Borough Council	Region 8: South East Valleys
Caerphilly County Borough CouncilRegion 8: South East ValleysCarmarthenshire County CouncilRegion 1: Carmarthen Bay and the Gower Region 10: Teifi and North CeredigionCeredigion County CouncilRegion 10: Teifi and North CeredigionCity and County of SwanseaRegion 11: Carmarthen Bay and the Gower Region 10: Teifi and North CeredigionCity of Cardiff CouncilRegion 11: Carmarthen Bay and the Gower Region 9: Tawe to Cadoxton Region 9: Tawe to Cadoxton Region 3: Clwyd Region 3: Clwyd Region 3: Clwyd Region 3: Clwyd Region 5: DeeDenbighshire County CouncilRegion 3: Clwyd Region 5: DeeFlintshire County CouncilRegion 5: DeeGwynedd CouncilRegion 5: DeeGwynedd CouncilRegion 7: Meirionnydd Region 6: Llŷn and Eryri Region 11: Usk Region 12: Wye Region 11: Usk Region 11: Usk Region 12: Wye Region 11: Usk Region 12: Wye Region 12: Wye Re	· · ·	
Carmarthenshire County CouncilRegion 1: Carmarthen Bay and the Gower Region 10: Teifi and North CeredigionCeredigion County CouncilRegion 10: Teifi and North CeredigionCity and County of SwanseaRegion 11: Carmarthen Bay and the Gower Region 11: Carmarthen Bay and the Gower Region 9: Tawe to CadoxtonCity of Cardiff CouncilRegion 1: Carmarthen Bay and the Gower Region 9: Tawe to CadoxtonCity of Cardiff CouncilRegion 1: Carmarthen Bay and the Gower Region 9: Tawe to CadoxtonCity of Cardiff CouncilRegion 1: Carmarthen Bay and the Gower Region 9: Tawe to CadoxtonConwy County Borough CouncilRegion 1: Carmarthen Bay and the Gower Region 3: Clwyd Region 3: Clwyd Region 5: DeeDenbighshire County CouncilRegion 5: DeeGwynedd CouncilRegion 5: Dee Region 5: DeeGwynedd CouncilRegion 5: Dee Region 6: Llŷn and Eryri Region 7: Meirionnydd Region 11: Usk Region 11: Usk Vale of Glamorgan CouncilRegion 9: Tawe to Cadoxton Region 11:		č
Ceredigion County CouncilRegion 10: Teifi and North CeredigionCeredigion County of SwanseaRegion 10: Teifi and North CeredigionCity and County of SwanseaRegion 10: Teifi and North CeredigionCity and County of SwanseaRegion 9: Tawe to CadoxtonCity of Cardiff CouncilRegion 9: Tawe to CadoxtonCity of Cardiff CouncilRegion 3: ClwydConwy County Borough CouncilRegion 3: ClwydRegion 3: ClwydRegion 3: ClwydRegion 5: DeeDenbighshire County CouncilPonbighshire County CouncilRegion 5: DeeFlintshire County CouncilRegion 5: DeeGwynedd CouncilRegion 5: DeeGwynedd CouncilRegion 7: MeirionnyddIsle of Anglesey County CouncilRegion 1: UshMonmouthshire County CouncilRegion 11: UskMerthyr Tydfil County Borough CouncilRegion 11: UskNeath Port Talbot CouncilRegion 12: Tawe to CadoxtonNewport City CouncilRegion 12: Cleddau and Pembrokeshire Coatal RiversPembrokeshire County CouncilRegion 11: UskPowys County CouncilRegion 12: Cleddau and Pembrokeshire Coatal RiversRegion 10: Teifi and North CeredigionRegion 11: UskRegion 11: UskRegion 11: UskRegion 12: WyeRegion 11: UskRegion 13: Cleddau and Pembrokeshire Coatal RiversRegion 14: Hafren DyfrdwyRhondda Cynon Ta		
Ceredigion County CouncilRegion 7: Meirionnydd Region 10: Teifi and North CeredigionCity and County of SwanseaRegion 10: Teifi and North CeredigionCity of Cardiff CouncilRegion 9: Tawe to CadoxtonCity of Cardiff CouncilRegion 3: ClwydConwy County Borough CouncilRegion 3: ClwydDenbighshire County CouncilRegion 3: ClwydRegion 5: DeeRegion 3: ClwydDenbighshire County CouncilRegion 5: DeeFlintshire County CouncilRegion 5: DeeGwynedd CouncilRegion 5: DeeGwynedd CouncilRegion 5: DeeSouth East ValleysRegion 7: MeirionnyddIsle of Anglesey County CouncilRegion 1: UshMerthyr Tydfil County Borough CouncilRegion 1: UshNewport City CouncilRegion 1: UskRegion 1: UskRegion 1: UskRegion 2: Cleddau and Pembrokeshire Coastal RiversRegion 1: UskRegion 1: UskPembrokeshire County CouncilRegion 2: Cleddau and Pembrokeshire Coastal RiversPowys County CouncilRegion 2: Cleddau and Pembrokeshire Coastal RiversRegion 1: UskRegion 1: Usk </th <th>Carmarthenshire County Council</th> <th></th>	Carmarthenshire County Council	
City and County of SwanseaRegion 10: Teifi and North CeredigionCity and County of SwanseaRegion 1: Carmarthen Bay and the Gower Region 9: Tawe to CadoxtonCity of Cardiff CouncilRegion 9: Tawe to CadoxtonConwy County Borough CouncilRegion 3: Clwyd Region 3: Clwyd Region 5: DeeDenbighshire County CouncilRegion 3: Clwyd Region 3: Clwyd Region 5: DeeFlintshire County CouncilRegion 5: DeeGwynedd CouncilRegion 5: DeeGwynedd CouncilRegion 5: DeeGwynedd CouncilRegion 7: MeirionnyddIsle of Anglesey County CouncilRegion 7: MeirionnyddNerthyr Tydfil County Borough CouncilRegion 13: Ynys MônMerthyr Tydfil County Borough CouncilRegion 11: UskNewport City CouncilRegion 9: Tawe to CadoxtonNewport City CouncilRegion 12: Cleddau and Pembrokeshire Coastal Rivers Region 11: UskPembrokeshire County CouncilRegion 2: Cleddau and Pembrokeshire Coastal Rivers Region 11: UskPowys County CouncilRegion 10: Teifi and North CeredigionPowys County CouncilRegion 11: Usk Region 11: UskPembrokeshire County Borough CouncilRegion 12: Wye Region 11: Usk Region 12: Wye Region 11: Usk Region 11: Us	Ceredigion County Council	<u> </u>
City and County of SwanseaRegion 1: Carmarthen Bay and the Gower Region 9: Tawe to CadoxtonCity of Cardiff CouncilRegion 9: Tawe to CadoxtonCity of Cardiff CouncilRegion 3: South East ValleysConwy County Borough CouncilRegion 3: ClwydRegion 5: DeeRegion 3: ClwydDenbighshire County CouncilRegion 3: ClwydFlintshire County CouncilRegion 3: ClwydGwynedd CouncilRegion 5: DeeGwynedd CouncilRegion 5: DeeGwynedd CouncilRegion 5: DeeGwynedd CouncilRegion 5: DeeGwynedd CouncilRegion 7: MeirionnyddIsle of Anglesey County CouncilRegion 7: MeirionnyddNerthyr Tydfil County Borough CouncilRegion 12: WyeNeath Port Talbot CouncilRegion 9: Tawe to CadoxtonNewport City CouncilRegion 2: Cleddau and Pembrokeshire Coastal Rivers Region 10: Teifi and North CeredigionPowys County CouncilRegion 12: WyePembrokeshire County Borough CouncilRegion 12: WyeRegion 11: UskRegion 12: WyeRegion 12: WeironnyddRegion 11: UskPembrokeshire County CouncilRegion 12: WyeRegion 11: UskRegion 11: UskRegion 12: WyeRegion 12: Wye <th>Cerealgion County Council</th> <th></th>	Cerealgion County Council	
City of Cardiff CouncilRegion 9: Tawe to CadoxtonCity of Cardiff CouncilRegion 8: South East ValleysConwy County Borough CouncilRegion 3: ClwydDenbighshire County CouncilRegion 3: ClwydDenbighshire County CouncilRegion 3: ClwydFlintshire County CouncilRegion 3: ClwydGwynedd CouncilRegion 5: DeeGwynedd CouncilRegion 5: DeeGwynedd CouncilRegion 5: DeeGwynedd CouncilRegion 7: MeirionnyddIsle of Anglesey County CouncilRegion 7: MeirionnyddMerthyr Tydfil County Borough CouncilRegion 11: UskMonmouthshire County CouncilRegion 9: Tawe to CadoxtonNewport City CouncilRegion 2: Cleddau and Pembrokeshire Coatsl RiversPembrokeshire County CouncilRegion 11: UskPembrokeshire County CouncilRegion 12: WyePowys County CouncilRegion 12: Cleddau and Pembrokeshire Coatsl RiversRegion 11: UskRegion 12: WyeRegion 12: WyeRegion 11: UskRegion 12: WyeRegion 12: WyePowys County CouncilRegion 12: Cleddau and Pembrokeshire Coatsl RiversRegion 11: UskRegion 12: WyeRegion 11: UskRegion 11: UskRegion 12: WyeRegion 11: Usk	City and County of Swansea	
City of Cardiff CouncilRegion 8: South East ValleysConwy County Borough CouncilRegion 3: ClwydRegion 4: ConwyRegion 3: ClwydRegion 5: DeeRegion 5: DeeDenbighshire County CouncilRegion 5: DeeFlintshire County CouncilRegion 5: DeeGwynedd CouncilRegion 5: DeeGwynedd CouncilRegion 5: DeeGwynedd CouncilRegion 5: DeeMonmouthshire County CouncilRegion 7: MerionnyddIsle of Anglesey County CouncilRegion 7: MerionnyddMerthyr Tydfil County Borough CouncilRegion 8: South East ValleysMonmouthshire County CouncilRegion 11: UskRegion 11: UskRegion 12: WyeNeath Port Talbot CouncilRegion 2: Cleddau and Pembrokeshire Coastal RiversPembrokeshire County CouncilRegion 10: Teifi and North CeredigionPowys County CouncilRegion 11: UskRegion 11: UskRegion 12: WyeRegion 11: UskRegion 12: WeeRegion 12: Cleddau and Pembrokeshire Coastal RiversRegion 12: Cleddau and Pembrokeshire Coastal RiversRegion 12: Cleddau and Pembrokeshire Coastal RiversRegion 12: UseRegion 11: UskRegion 12: Cleddau and Pembrokeshire Coastal RiversRegion 12: Cleddau and Pembrokeshire Coastal Rivers	City and county of Swansea	
Conwy County Borough CouncilRegion 3: Clwyd Region 4: Conwy Region 5: DeeDenbighshire County CouncilRegion 3: Clwyd Region 5: DeeFlintshire County CouncilRegion 5: DeeGwynedd CouncilRegion 5: DeeGwynedd CouncilRegion 5: DeeGwynedd CouncilRegion 5: DeeJale of Anglesey County CouncilRegion 6: Llŷn and Eryri Region 7: MeirionnyddMerthyr Tydfil County Borough CouncilRegion 7: MeirionnyddMerthyr Tydfil County Borough CouncilRegion 13: Ynys Môn Region 11: Usk Region 12: WyeNeath Port Talbot CouncilRegion 9: Tawe to Cadoxton Region 11: Usk Region 11: Usk Vale of Glamorgan CouncilRegion 11: Usk Region 11: Usk<	City of Cardiff Council	-
Region 4: Conwy Region 5: DeeDenbighshire County CouncilRegion 3: Clwyd Region 5: DeeFlintshire County CouncilRegion 5: DeeGwynedd CouncilRegion 5: Dee Region 6: Llŷn and Eryri Region 7: MeirionnyddIsle of Anglesey County CouncilRegion 7: MeirionnyddMerthyr Tydfil County Borough CouncilRegion 13: Ynys Môn Region 12: WyeMerthyr Tydfil County Borough CouncilRegion 11: Usk Region 9: Tawe to Cadoxton Region 11: UskPembrokeshire County CouncilRegion 2: Cleddau and Pembrokeshire Coastal Rivers Region 10: Teifi and North Ceredigion Powys County CouncilPowys County CouncilRegion 12: Wye Region 12: Usk Region 12: Cleddau and Pembrokeshire Coastal Rivers Region 12: Usk Region 12: Usk Region 12: Wye Region 12: Wye Region 12: Usk Region 12: Usk Region 12: Wye Region 12: Wye Region 12: Wye Region 12: Usk Region 12: Wye Region 12: Usk Region 12: Usk Region 12: Wye Region 11: Usk Yahondda Cynon Taf County Borough CouncilRegion 12: Tawe to Cadoxton Region 11: Usk Yale of Glamorgan Council	-	
LetterRegion 5: DeeDenbighshire County CouncilRegion 3: ClwydFlintshire County CouncilRegion 5: DeeGwynedd CouncilRegion 5: DeeGwynedd CouncilRegion 5: DeeGwynedd CouncilRegion 5: DeeGwynedd CouncilRegion 7: MeironnyddIsle of Anglesey County CouncilRegion 7: MeironnyddMerthyr Tydfil County Borough CouncilRegion 13: Ynys MônMerthyr Tydfil County CouncilRegion 11: UskMonmouthshire County CouncilRegion 9: Tawe to CadoxtonNewport City CouncilRegion 2: Cleddau and Pembrokeshire Coastal RiversPembrokeshire County CouncilRegion 12: Cleddau and Pembrokeshire Coastal RiversPowys County CouncilRegion 12: Cleddau and Pembrokeshire Coastal RiversPowys County CouncilRegion 12: Cleddau and Pembrokeshire Coastal RiversRegion 11: UskRegion 12: Cleddau and Pembrokeshire Coastal RiversRegion 12: Cleddau and Pembrokeshire Coastal RiversRegion 11: UskRegion 12: Cleddau and Pembrokeshire Coastal RiversRegion 11: UskRegion 11: UskRegion 12: Kleddau and Pembrokeshire Coastal RiversRegion 11: UskRegion 11: UskRegion 12: WeeRegion 11: UskRegion 12: WeeRegion 11: UskRegion 12: WeeRegion 11: UskRegion 13: Wordda Cynon Taf County Borough CouncilRegion 12: WeeVale of Glamorgan CouncilRegion 9: Tawe to CadoxtonKale of Glamorgan CouncilRegion 9: Tawe to CadoxtonKale of Glamorgan CouncilRegion 9: Tawe to Cadoxton </th <th>conny county borough countri</th> <th><b>c</b> ,</th>	conny county borough countri	<b>c</b> ,
Denbighshire County CouncilRegion 3: Clwyd Region 5: DeeFlintshire County CouncilRegion 5: DeeGwynedd CouncilRegion 5: DeeGwynedd CouncilRegion 5: DeeRegion C: Llŷn and Eryri Region 7: MeirionnyddIsle of Anglesey County CouncilRegion 7: MeirionnyddMerthyr Tydfil County Borough CouncilRegion 13: Ynys MônMerthyr Tydfil County CouncilRegion 13: Ynys MônMerthyr Talbot CouncilRegion 12: WyeNeath Port Talbot CouncilRegion 9: Tawe to CadoxtonNewport City CouncilRegion 2: Cleddau and Pembrokeshire Coastal Rivers Region 10: Teifi and North CeredigionPowys County CouncilRegion 2: Cleddau and Pembrokeshire Coastal Rivers Region 12: WyePowys County CouncilRegion 12: WyeRegion 12: Cleddau and Pembrokeshire Coastal Rivers Region 10: Teifi and North Ceredigion Region 12: WyeRegion 11: UskRegion 12: WyeRegion 11: UskRegion 12: WyeRegion 11: Usk		
Flintshire County CouncilRegion 5: DeeGwynedd CouncilRegion 5: DeeGwynedd CouncilRegion 5: DeeGwynedd CouncilRegion 6: Llŷn and EryriRegion 7: MeirionnyddRegion 7: MeirionnyddIsle of Anglesey County CouncilRegion 13: Ynys MônMerthyr Tydfil County Borough CouncilRegion 13: Ynys MônMerthyr Tydfil County CouncilRegion 11: UskMonmouthshire County CouncilRegion 12: WyeNeath Port Talbot CouncilRegion 9: Tawe to CadoxtonNewport City CouncilRegion 12: WyePembrokeshire County CouncilRegion 2: Cleddau and Pembrokeshire Coastal Rivers Region 10: Teifi and North CeredigionPowys County CouncilRegion 10: Teifi and North Ceredigion Region 11: UskPowys County CouncilRegion 12: WyeRegion 12: WyeRegion 11: UskRegion 12: WyeRegion 11: UskRhondda Cynon Taf County Borough CouncilRegion 12: WyeTorfaen County Borough CouncilRegion 11: UskVale of Glamorgan CouncilRegion 9: Tawe to Cadoxton	Denbighshire County Council	-
Flintshire County CouncilRegion 5: DeeGwynedd CouncilRegion 5: DeeGwynedd CouncilRegion 6: Llŷn and Eryri Region 7: MeirionnyddIsle of Anglesey County CouncilRegion 7: MeirionnyddMerthyr Tydfil County Borough CouncilRegion 3: Ynys MônMerthyr Tydfil County Borough CouncilRegion 1: Usk Region 1: Usk Region 1: Usk Region 9: Tawe to CadoxtonNewport City CouncilRegion 9: Tawe to CadoxtonNewport City CouncilRegion 2: Cleddau and Pembrokeshire Coastal Rivers Region 10: Teifi and North CeredigionPowys County CouncilRegion 2: Cleddau and Pembrokeshire Coastal Rivers Region 11: Usk Region 12: WyePowys County CouncilRegion 1: Usk Region 1: Usk Yale of Glamorgan Council		<b>c</b> ,
Gwynedd CouncilRegion 5: Dee Region 6: Llŷn and Eryri Region 7: MeirionnyddIsle of Anglesey County CouncilRegion 7: MeirionnyddMerthyr Tydfil County Borough CouncilRegion 13: Ynys MônMerthyr Tydfil County CouncilRegion 11: Usk Region 11: Usk Region 12: WyeNeath Port Talbot CouncilRegion 9: Tawe to CadoxtonNewport City CouncilRegion 2: Cleddau and Pembrokeshire Coastal Rivers Region 10: Teifi and North CeredigionPowys County CouncilRegion 2: Cleddau and Pembrokeshire Coastal Rivers Region 11: Usk Region 12: WyePowys County CouncilRegion 2: Cleddau and Pembrokeshire Coastal Rivers Region 10: Teifi and North CeredigionPowys County CouncilRegion 12: Wye Region 11: Usk Region 11: Usk Vale of Glamorgan Council	Flintshire County Council	
Region 6: Llŷn and Eryri Region 7: MeirionnyddIsle of Anglesey County CouncilRegion 7: MeirionnyddMerthyr Tydfil County Borough CouncilRegion 13: Ynys MônMerthyr Tydfil County CouncilRegion 11: Usk Region 11: UskNeath Port Talbot CouncilRegion 9: Tawe to CadoxtonNewport City CouncilRegion 2: Cleddau and Pembrokeshire Coastal Rivers Region 10: Teifi and North CeredigionPowys County CouncilRegion 2: Cleddau and Pembrokeshire Coastal Rivers Region 10: Teifi and North CeredigionPowys County CouncilRegion 12: WyeRegion 11: Usk Region 12: WyeRegion 12: WyePowys County CouncilRegion 12: Cleddau and Pembrokeshire Coastal Rivers Region 10: Teifi and North CeredigionPowys County CouncilRegion 12: WyeRegion 11: Usk Region 12: WyeRegion 11: Usk Region 12: WyeRhondda Cynon Taf County Borough CouncilRegion 12: WyeTorfaen County Borough CouncilRegion 11: Usk Region 12: WyeVale of Glamorgan CouncilRegion 9: Tawe to Cadoxton		-
Region 7: MeirionnyddIsle of Anglesey County CouncilRegion 13: Ynys MônMerthyr Tydfil County Borough CouncilRegion 8: South East ValleysMonmouthshire County CouncilRegion 11: UskNeath Port Talbot CouncilRegion 9: Tawe to CadoxtonNewport City CouncilRegion 2: Cleddau and Pembrokeshire Coastal RiversPembrokeshire County CouncilRegion 10: Teifi and North CeredigionPowys County CouncilRegion 10: Teifi and North CeredigionPowys County CouncilRegion 11: UskRegion 11: UskRegion 11: UskRegion 11: UskRegion 11: UskPowys County CouncilRegion 2: Cleddau and Pembrokeshire Coastal RiversRegion 11: UskRegion 11: UskRegion 12: WyeRegion 11: UskRegion 11: UskRegion 11: UskRegion 12: WyeRegion 11: UskRegion 14: Hafren DyfrdwyRhondda Cynon Taf County Borough CouncilTorfaen County Borough CouncilRegion 9: Tawe to CadoxtonVale of Glamorgan CouncilRegion 9: Tawe to Cadoxton	· · · · · · · · · · · · · · · · · · ·	C C
Isle of Anglesey County CouncilRegion 13: Ynys MônMerthyr Tydfil County Borough CouncilRegion 12: WysMonmouthshire County CouncilRegion 11: UskNeath Port Talbot CouncilRegion 12: WyeNeath Port Talbot CouncilRegion 9: Tawe to CadoxtonNewport City CouncilRegion 2: Cleddau and Pembrokeshire Coastal Rivers Region 10: Teifi and North CeredigionPowys County CouncilRegion 2: Cleddau and Pembrokeshire Coastal Rivers Region 10: Teifi and North CeredigionPowys County CouncilRegion 12: WyeRegion 11: UskRegion 12: Cleddau and Pembrokeshire Coastal Rivers Region 11: UskPowys County CouncilRegion 2: Cleddau and Pembrokeshire Coastal Rivers Region 11: UskPowys County CouncilRegion 12: WyePowys County CouncilRegion 11: Usk Region 11: UskPomothada Cynon Taf County Borough CouncilRegion 12: WyeTorfaen County Borough CouncilRegion 11: Usk Region 11: UskVale of Glamorgan CouncilRegion 12: Wye		<b>c</b> , ,
Monmouthshire County CouncilRegion 11: Usk Region 12: WyeNeath Port Talbot CouncilRegion 9: Tawe to CadoxtonNewport City CouncilRegion 9: Tawe to CadoxtonPembrokeshire County CouncilRegion 2: Cleddau and Pembrokeshire Coastal Rivers Region 10: Teifi and North CeredigionPowys County CouncilRegion 2: Cleddau and Pembrokeshire Coastal Rivers Region 10: Teifi and North CeredigionPowys County CouncilRegion 2: Cleddau and Pembrokeshire Coastal Rivers Region 10: Teifi and North CeredigionPowys County CouncilRegion 11: Usk Region 12: Wye Region 11: Usk Region 11: Usk Region 11: Usk Region 11: Usk Region 11: Usk Region 11: Usk Region 12: Wye Region 11: Usk Region 11: Usk	Isle of Anglesey County Council	
Neath Port Talbot CouncilRegion 12: WyeNewport City CouncilRegion 9: Tawe to CadoxtonNewport City CouncilRegion 8: South East Valleys Region 11: UskPembrokeshire County CouncilRegion 2: Cleddau and Pembrokeshire Coastal Rivers Region 10: Teifi and North CeredigionPowys County CouncilRegion 2: Cleddau and Pembrokeshire Coastal Rivers Region 10: Teifi and North CeredigionPowys County CouncilRegion 2: Cleddau and Pembrokeshire Coastal Rivers Region 10: Teifi and North Ceredigion Region 9: Tawe to Cadoxton Region 11: Usk Region 11: Usk Region 12: Wye Region 14: Hafren DyfrdwyRhondda Cynon Taf County Borough CouncilRegion 12: Wath Period Region 14: Hafren DyfrdwyVale of Glamorgan CouncilRegion 12: Wath Period Region 9: Tawe to Cadoxton Region 11: Usk	Merthyr Tydfil County Borough Council	Region 8: South East Valleys
Neath Port Talbot CouncilRegion 9: Tawe to CadoxtonNewport City CouncilRegion 8: South East Valleys Region 11: UskPembrokeshire County CouncilRegion 2: Cleddau and Pembrokeshire Coastal Rivers Region 10: Teifi and North CeredigionPowys County CouncilRegion 2: Cleddau and Pembrokeshire Coastal Rivers Region 10: Teifi and North CeredigionPowys County CouncilRegion 2: Cleddau and Pembrokeshire Coastal Rivers Region 10: Teifi and North CeredigionPowys County CouncilRegion 10: Teifi and North Ceredigion Region 11: Usk Region 11: Usk Region 11: Usk Region 11: Usk Region 12: Wye Region 14: Hafren DyfrdwyRhondda Cynon Taf County Borough CouncilRegion 12: National South East Valleys Region 11: Usk Region 12: National South East ValleysVale of Glamorgan CouncilRegion 12: National South East Valleys Region 11: Usk	Monmouthshire County Council	Region 11: Usk
Newport City CouncilRegion 8: South East Valleys Region 11: UskPembrokeshire County CouncilRegion 2: Cleddau and Pembrokeshire Coastal Rivers Region 10: Teifi and North CeredigionPowys County CouncilRegion 2: Cleddau and Pembrokeshire Coastal Rivers Region 10: Teifi and North CeredigionPowys County CouncilRegion 2: Cleddau and Pembrokeshire Coastal Rivers Region 10: Teifi and North CeredigionPowys County CouncilRegion 2: Cleddau and Pembrokeshire Coastal Rivers Region 10: Teifi and North Ceredigion Region 9: Tawe to Cadoxton Region 11: Usk Region 11: Usk Region 12: Wye Region 14: Hafren DyfrdwyRhondda Cynon Taf County Borough Council Torfaen County Borough CouncilRegion 11: Usk Region 11: UskVale of Glamorgan CouncilRegion 12: Wye Region 9: Tawe to Cadoxton Region 11: Usk		Region 12: Wye
Region 11: UskPembrokeshire County CouncilRegion 2: Cleddau and Pembrokeshire Coastal Rivers Region 10: Teifi and North CeredigionPowys County CouncilRegion 2: Cleddau and Pembrokeshire Coastal Rivers Region 10: Teifi and North CeredigionPowys County CouncilRegion 2: Cleddau and Pembrokeshire Coastal Rivers Region 10: Teifi and North CeredigionPowys County CouncilRegion 2: Cleddau and Pembrokeshire Coastal Rivers Region 10: Teifi and North CeredigionPowys County CouncilRegion 2: Meirionnydd Region 9: Tawe to Cadoxton Region 11: Usk Region 14: Hafren DyfrdwyRhondda Cynon Taf County Borough CouncilRegion 8: South East Valleys Torfaen County Borough CouncilTorfaen County Borough CouncilRegion 9: Tawe to Cadoxton Region 11: UskVale of Glamorgan CouncilRegion 9: Tawe to Cadoxton	Neath Port Talbot Council	Region 9: Tawe to Cadoxton
Pembrokeshire County CouncilRegion 2: Cleddau and Pembrokeshire Coastal Rivers Region 10: Teifi and North CeredigionPowys County CouncilRegion 7: Meirionnydd Region 9: Tawe to Cadoxton Region 11: Usk Region 12: Wye Region 14: Hafren DyfrdwyRhondda Cynon Taf County Borough CouncilRegion 12: Martine Region 8: South East Valleys Torfaen County Borough CouncilVale of Glamorgan CouncilRegion 12: Tawe to Cadoxton Region 11: Usk	Newport City Council	Region 8: South East Valleys
Region 10: Teifi and North CeredigionPowys County CouncilRegion 7: MeirionnyddRegion 9: Tawe to CadoxtonRegion 9: Tawe to CadoxtonRegion 11: UskRegion 12: WyeRegion 14: Hafren DyfrdwyRhondda Cynon Taf County Borough CouncilRegion 8: South East ValleysTorfaen County Borough CouncilRegion 11: UskVale of Glamorgan CouncilRegion 9: Tawe to Cadoxton		Region 11: Usk
Powys County CouncilRegion 7: Meirionnydd Region 9: Tawe to Cadoxton Region 11: Usk Region 12: Wye Region 14: Hafren DyfrdwyRhondda Cynon Taf County Borough CouncilRegion 8: South East ValleysTorfaen County Borough CouncilRegion 11: Usk Region 11: UskVale of Glamorgan CouncilRegion 9: Tawe to Cadoxton	Pembrokeshire County Council	Region 2: Cleddau and Pembrokeshire Coastal Rivers
Region 9: Tawe to Cadoxton Region 11: Usk Region 12: Wye Region 14: Hafren DyfrdwyRhondda Cynon Taf County Borough CouncilRegion 13: Usk Region 14: Hafren DyfrdwyTorfaen County Borough CouncilRegion 8: South East ValleysVale of Glamorgan CouncilRegion 9: Tawe to Cadoxton		Region 10: Teifi and North Ceredigion
Region 11: Usk Region 12: WyeRegion 14: Hafren DyfrdwyRhondda Cynon Taf County Borough CouncilTorfaen County Borough CouncilTorfaen County Borough CouncilRegion 11: UskVale of Glamorgan CouncilRegion 9: Tawe to Cadoxton	Powys County Council	<b>u</b> ,
Region 12: Wye Region 14: Hafren DyfrdwyRhondda Cynon Taf County Borough CouncilRegion 14: Hafren DyfrdwyTorfaen County Borough CouncilRegion 8: South East ValleysVale of Glamorgan CouncilRegion 9: Tawe to Cadoxton		Ū
Region 14: Hafren DyfrdwyRhondda Cynon Taf County Borough CouncilRegion 8: South East ValleysTorfaen County Borough CouncilRegion 11: UskVale of Glamorgan CouncilRegion 9: Tawe to Cadoxton		-
Rhondda Cynon Taf County Borough CouncilRegion 8: South East ValleysTorfaen County Borough CouncilRegion 11: UskVale of Glamorgan CouncilRegion 9: Tawe to Cadoxton		
Torfaen County Borough CouncilRegion 11: UskVale of Glamorgan CouncilRegion 9: Tawe to Cadoxton		
Vale of Glamorgan Council         Region 9: Tawe to Cadoxton		<b>.</b> .
Wrexham County Borough Council Region 5: Dee	-	
	Wrexham County Borough Council	Region 5: Dee

### Wales Situation Report



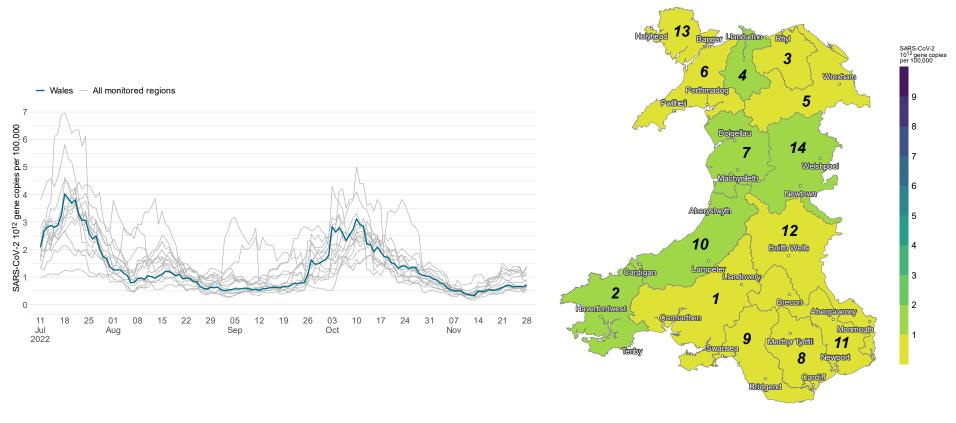


Figure 2 - National (blue lines) and Regions (grey lines) Rolling Mean SARS-CoV-2 gc/day per 100k Figure 3 - National Heat Map showing Regional Mean SARS-CoV-2 gc/day per 100k

#### Wales Situation report:

- The trend in the national mean wastewater signal has been unstable, with both increases and decreases over the last four weeks.
- Since the last report, SARS-CoV-2 viral load has increased across the country. However, the signal decreased at Clwyd, Conwy, Llŷn and Eryri, Teifi and North Ceredigion and Hafren Dyfrdwy, and remained level at Carmarthen Bay and the Gower, Tawe to Cadoxton and Ynys Môn.

Region name	Number of sites monitored	% regional population covered	No. sites with High Signal Level	No. sites with Rapid Increase	No. sites with Increasing Signal Level
Region 1: Carmarthen Bay and the Gower	4	57	0	0	0
Region 2: Cleddau and Pembrokeshire Coastal Rivers	4	39	0	1	0
Region 3: Clwyd	2	54	0	1	0
Region 4: Conwy	2	82	0	0	0
Region 5: Dee	4	46	0	0	0
Region 6: Llŷn and Eryri	4	34	0	0	0
Region 7: Meirionnydd	3	28	0	0	1
Region 8: South East Valleys	2	82	0	0	0
Region 9: Tawe to Cadoxton	5	73	0	0	0
Region 10: Teifi and North Ceredigion	3	30	0	0	0
Region 11: Usk	4	86	0	1	0
Region 12: Wye	4	36	0	1	1
Region 13: Ynys Môn	3	37	0	0	0
Region 14: Hafren Dyfrdwy	3	26	0	0	0

 Table 1 - Regional Alert Indicators Watchlist. Indicates how many sites in the region have hit trigger points since last report.

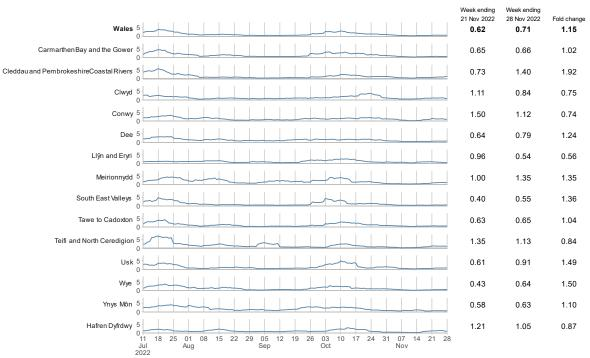


Figure 4 - National & Regional trends and fold change. SARS-CoV-2 gc/day per 100k

### Region 1: Carmarthen Bay and the Gower

Hywel Dda University Health Board Swansea Bay University Health Board

Carmarthen County Council Swansea Council

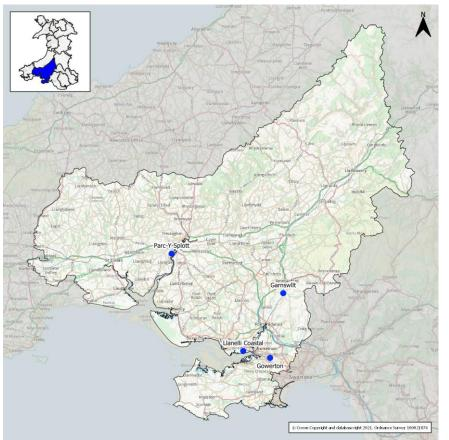


Figure 5 - Region 1 Map

#### **Region 1 situation report:**

- Wastewater signal in the region has been unstable, with both increases and decreases over the last four weeks. However, the overall signal change in that period is a decrease.
- Compared with last week, the signal has remained level across the region. However, the signal increased at Garnswilt, Gowerton and Parc-Y-Splott, and decreased at Llanelli Coastal.
- No indicators were triggered during the last reporting period.
- There were two samples missing from Garnswllt and Parc-Y-Splott and one sample missing from Gowerton and Llanelli Coastal.

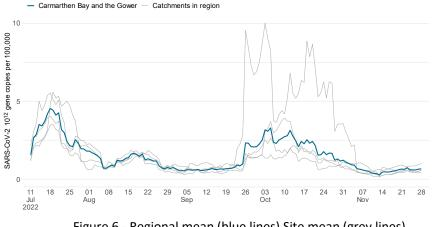


Figure 6 - Regional mean (blue lines) Site mean (grey lines) SARS-CoV-2 gc/day per 100k

#### Wastewater Monitoring in Wales – Weekly Report

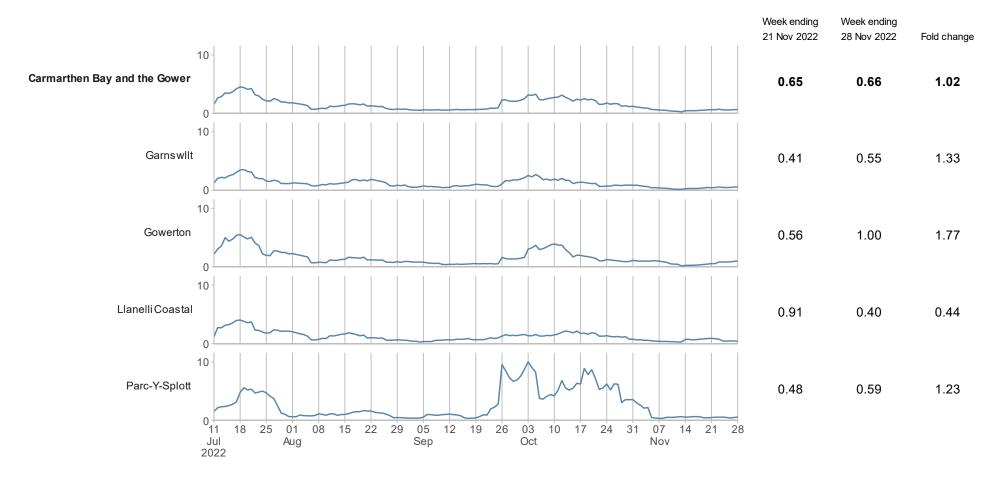


Figure 7 - Regional & Catchment trends and fold change. SARS-CoV-2 gc/day per 100k

### Region 2: Cleddau and Pembrokeshire Coastal Rivers

This section is relevant for:

Hywel Dda University Health Board

Pembrokeshire County Council

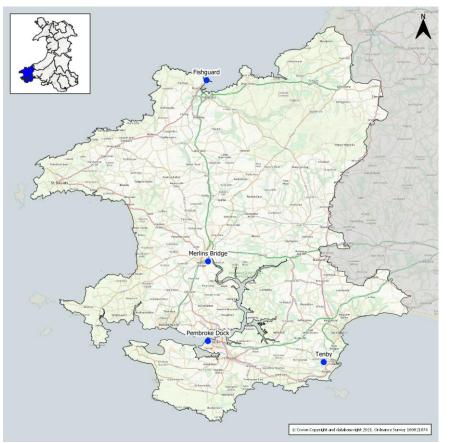
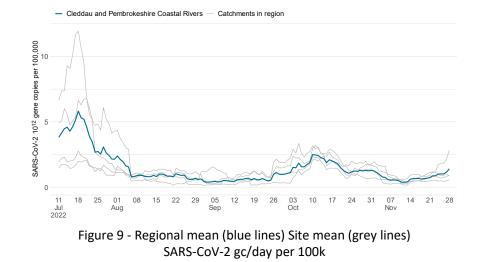


Figure 8 - Region 2 Map

#### **Region 2 situation report:**

- Wastewater signal in the region has been unstable, with both increases and decreases over the last four weeks. The overall signal in that period has remained level.
- Compared with last week, the signal has increased across the region. However, the signal decreased at Fishguard.
- The Rapid Increase indicator was triggered at Merlin's Bridge during the last reporting period.
- There was one sample from Fishguard and two samples missing from Merlin's Bridge, Pembroke Dock and Tenby.



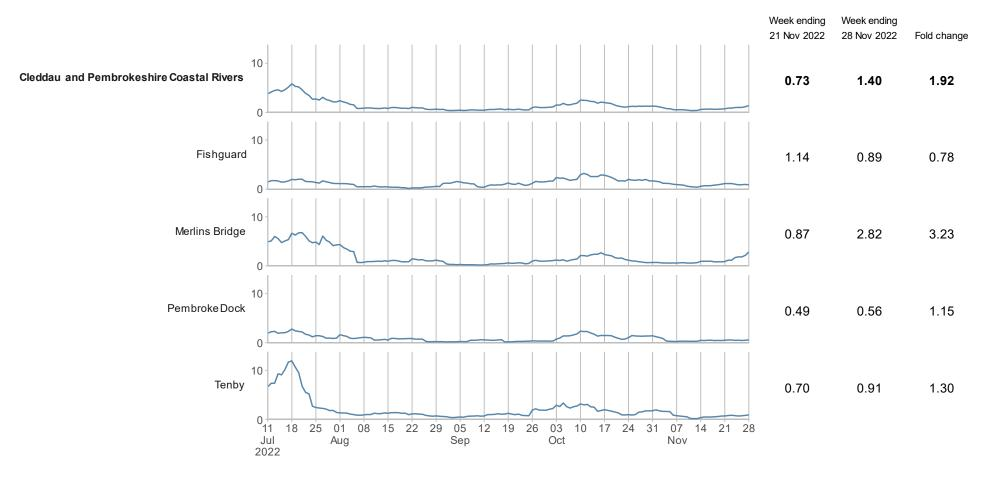


Figure 10 - Regional & Catchment trends and fold change. SARS-CoV-2 gc/day per 100k

### Region 3: Clwyd

This section is relevant for:

Betsi Cadwaladr University Health Board

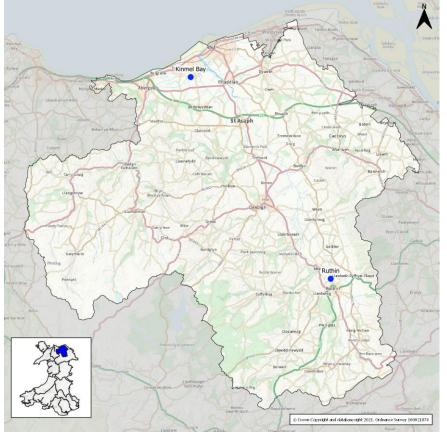


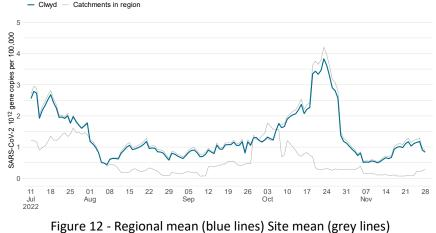
Figure 11 - Region 3 Map

#### **Region 3 situation report:**

- Wastewater signal in the region has been unstable, with both increases and decreases over the last four weeks. However, the overall signal change in that period is a decrease.
- Compared with last week, the signal has decreased across the region. However, the signal increased at Ruthin.
- The Rapid Increase indicator was triggered at Ruthin during the last reporting period.
- There were no sampling issues during the last reporting period.

**Denbighshire County Council** 

**Conwy County Council** 



SARS-CoV-2 gc/day per 100k

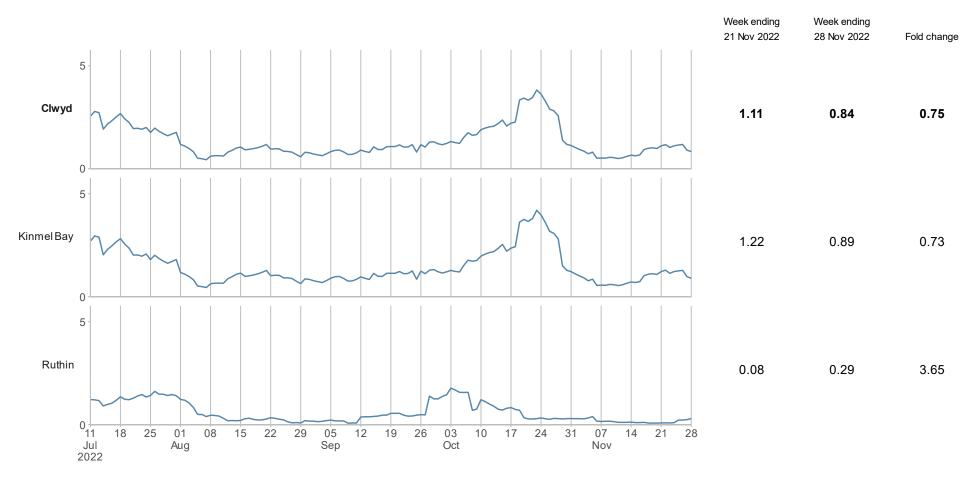


Figure 13 - Regional & Catchment trends and fold change. SARS-CoV-2 gc/day per 100k

### Region 4: Conwy

This section is relevant for:

Betsi Cadwaladr University Health Board

**Conwy County Council** 

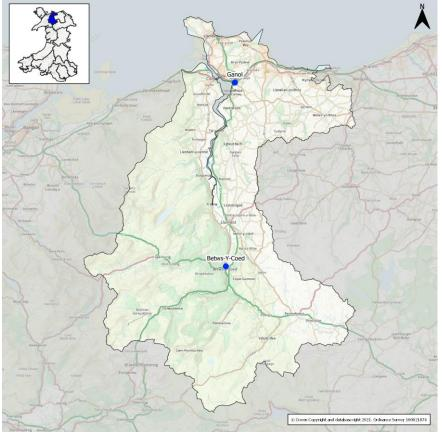


Figure 14 - Region 4 Map

#### **Region 4 situation report:**

- Wastewater signal in the region has been unstable, with both increases and decreases over the last four weeks. However, the overall signal change in that period is a decrease.
- Compared with last week, the signal has decreased across the region.
- No indicators were triggered during the last reporting period.
- There was one sample from Ganol with a SARS-CoV-2 concentration below the limit of detection (LOD).

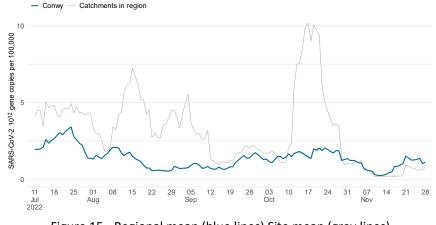


Figure 15 - Regional mean (blue lines) Site mean (grey lines) SARS-CoV-2 gc/day per 100k

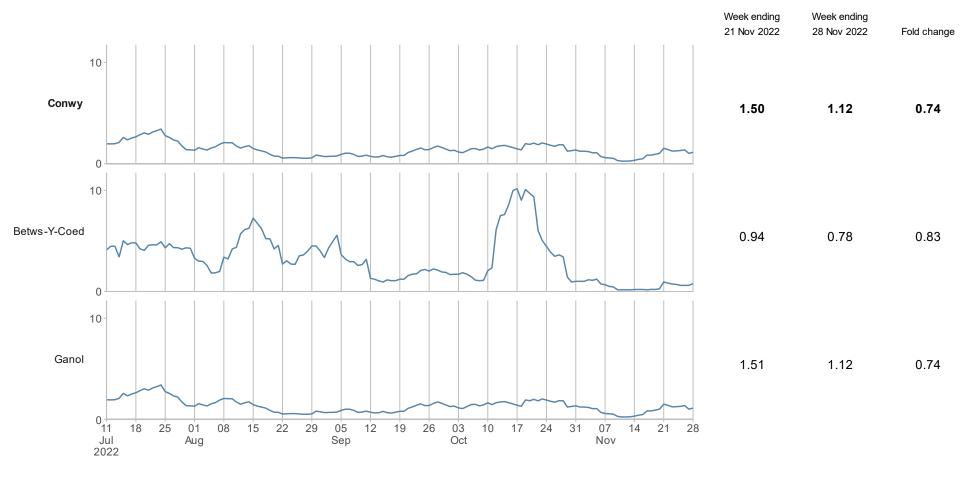


Figure 16 - Regional & Catchment trends and fold change. SARS-CoV-2 gc/day per 100k

### Region 5: Dee

Wrexham Council
-----------------

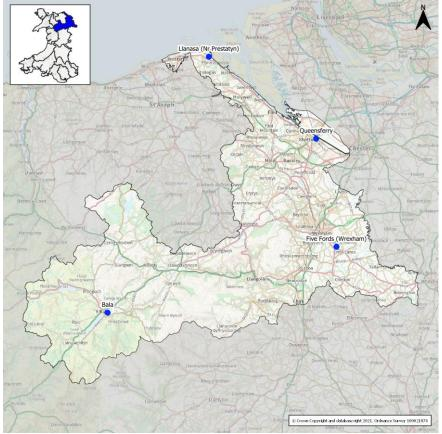


Figure 17 - Region 5 Map

#### **Region 5 situation report:**

- Wastewater signal in the region has been unstable, with both increases and decreases over the last four weeks. The overall signal in that period has remained level.
- Compared with last week, the signal has increased across the region. However, the signal decreased at Bala and Llanasa (Nr Prestatyn).
- No indicators were triggered during the last reporting period.
- There were no sampling issues during the last reporting period.

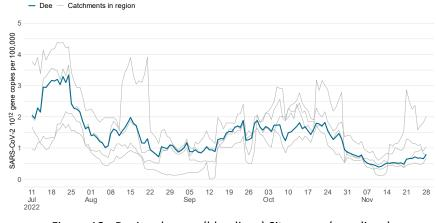


Figure 18 - Regional mean (blue lines) Site mean (grey lines) SARS-CoV-2 gc/day per 100k

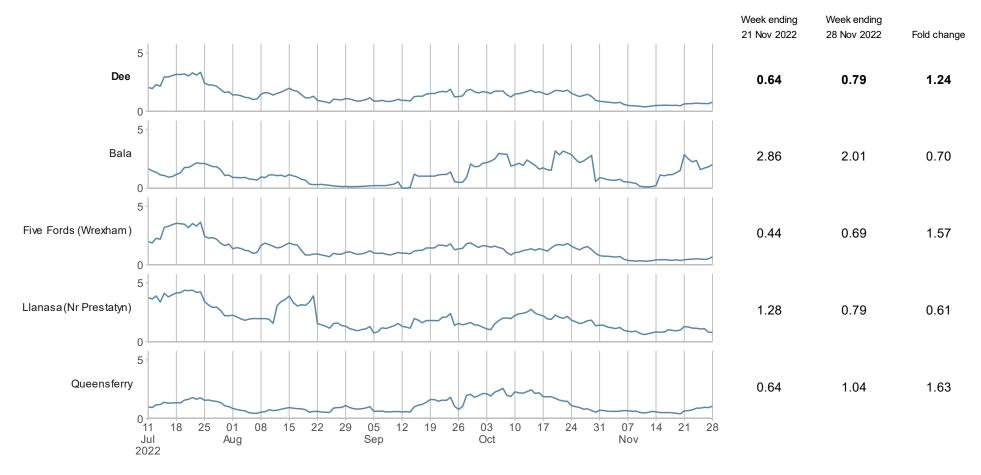


Figure 19 - Regional & Catchment trends and fold change. SARS-CoV-2 gc/day per 100k

## Region 6: Llŷn and Eryri

This section is relevant for:

Betsi Cadwaladr University Health Board

**Gwynedd County Council** 

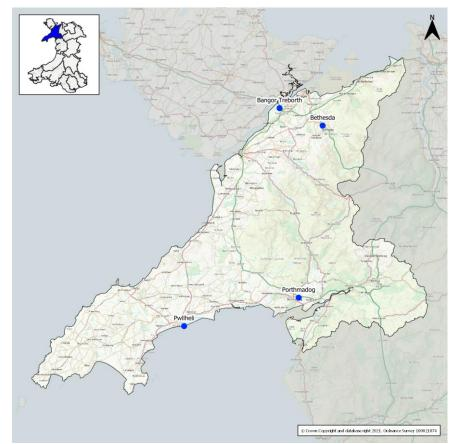


Figure 20 - Region 6 Map

#### **Region 6 situation report:**

- Wastewater signal in the region has been unstable, with both increases and decreases over the last four weeks. However, the overall signal change in that period is a decrease.
- Compared with last week, the signal has decreased across the region. However, the signal increased at Bethesda and Pwllheli.
- No indicators were triggered during the last reporting period.
- There was one sample from Porthmadog with a SARS-CoV-2 concentration below the LOD. Also, there were two samples missing from Pwllheli.

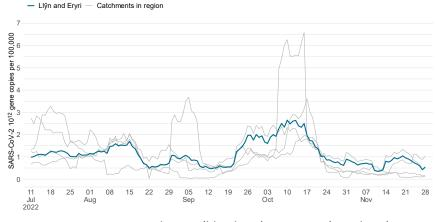


Figure 21 - Regional mean (blue lines) Site mean (grey lines) SARS-CoV-2 gc/day per 100k

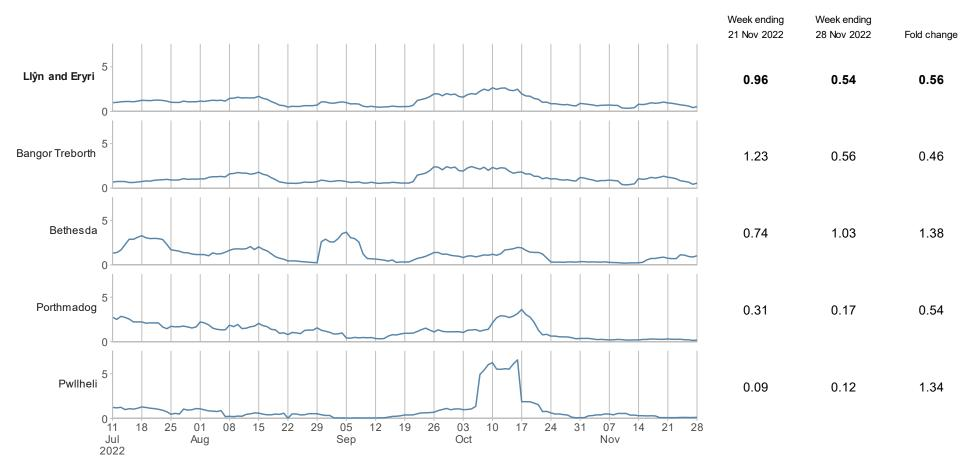


Figure 22 - Regional & Catchment trends and fold change. SARS-CoV-2 gc/day per 100k

### Region 7: Meirionnydd

	Betsi Cadwaladr University Health Board	Gwynedd County Council
This section is relevant for:	Powys Teaching Health Board	Powys County Council
	Hywel Dda University Health Board	Ceredigion County Council

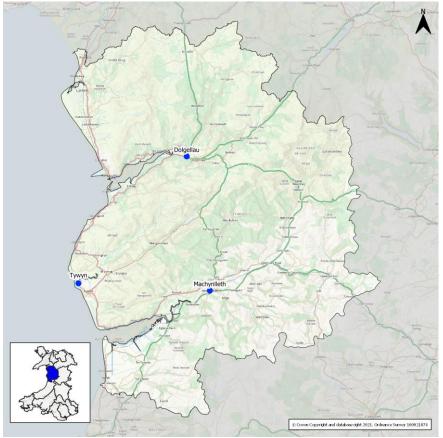


Figure 23 - Region 7 Map

#### **Region 7 situation report:**

- Wastewater signal in the region has been unstable, with both increases and decreases over the last four weeks. However, the overall signal change in that period is an increase.
- Compared with last week, the signal has increased across the region. However, the signal decreased at Dolgellau.
- The Increasing Signal Level indicator was triggered at Tywyn during the last reporting period.
- There was one sample from Dolgellau with a SARS-CoV-2 concentration below the LOD.

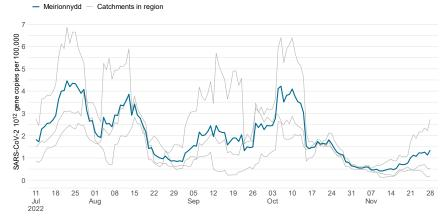


Figure 24 - Regional mean (blue lines) Site mean (grey lines) SARS-CoV-2 gc/day per 100k

#### Wastewater Monitoring in Wales – Weekly Report

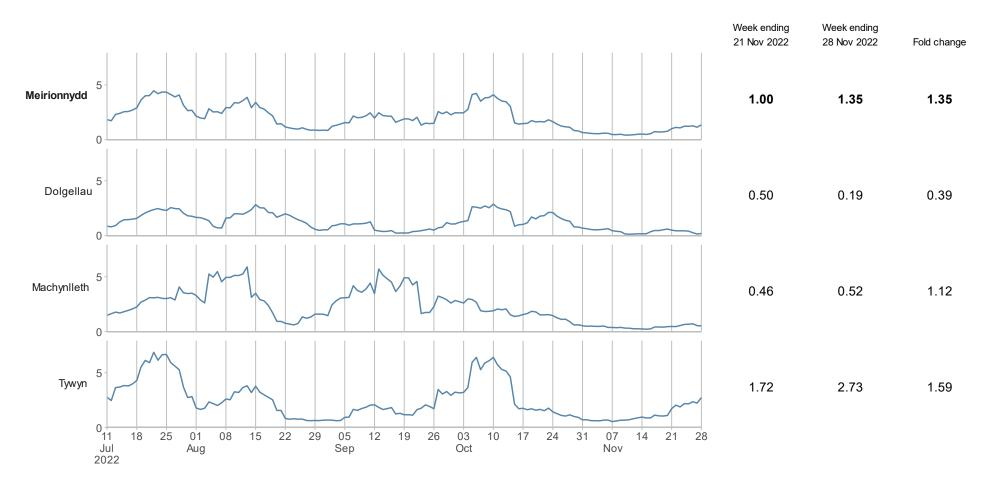


Figure 25 - Regional & Catchment trends and fold change. SARS-CoV-2 gc/day per 100k

### Region 8: South East Valleys

	Aneurin Bevan University Health Board	Cardiff Council	Caerphilly Council
This section is relevant for:	Cardiff & Vale University Health Board	Rhondda Cynon Taf Council	Blaenau Gwent Council
	Cwm Taf University Health Board	Merthyr Tydfil Council	Newport Council

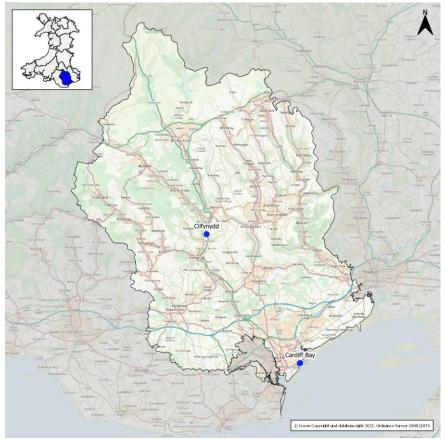
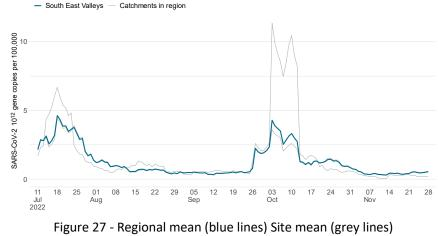


Figure 26 - Region 8 Map

#### **Region 8 situation report:**

- Wastewater signal in the region has been unstable, with both increases and decreases over the last four weeks. However, the overall signal change in that period is a decrease.
- Compared with last week, the signal has increased across the region. However, the signal decreased at Cilfynydd.
- No indicators were triggered during the last reporting period.
- There was one sample missing from each of the sites in the region.



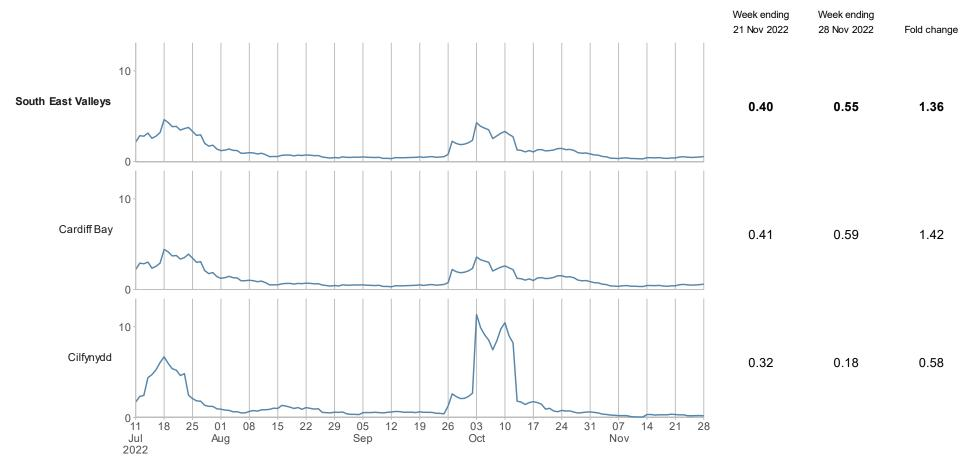
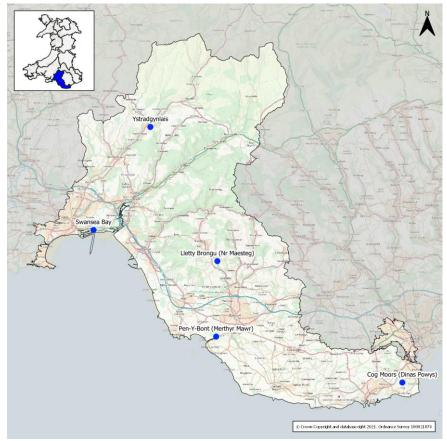


Figure 28 - Regional & Catchment trends and fold change. SARS-CoV-2 gc/day per 100k

### Region 9: Tawe to Cadoxton

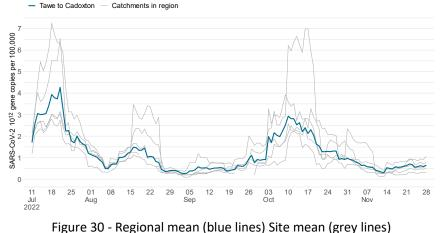
Cardif This section is relevant for: Cwm <sup>-1</sup> Swans
--





#### **Region 9 situation report:**

- Wastewater signal in the region has been unstable, with both increases and decreases over the last four weeks. However, the overall signal change in that period is a decrease.
- Compared with last week, the signal has remained level across the region. However, the signal increased at Lletty Brongu (Nr Maesteg), Pen-Y-Bont (Merthyr Mawr) and Ystradgynlais.
- No indicators were triggered during the last reporting period.
- There was one sample missing each of the sites in the region. Access issues at Swansea Bay between 9 – 24 August and 13 September – 2 October resulted in some missing samples causing breaks in the series for that site.



SARS-CoV-2 gc/day per 100k

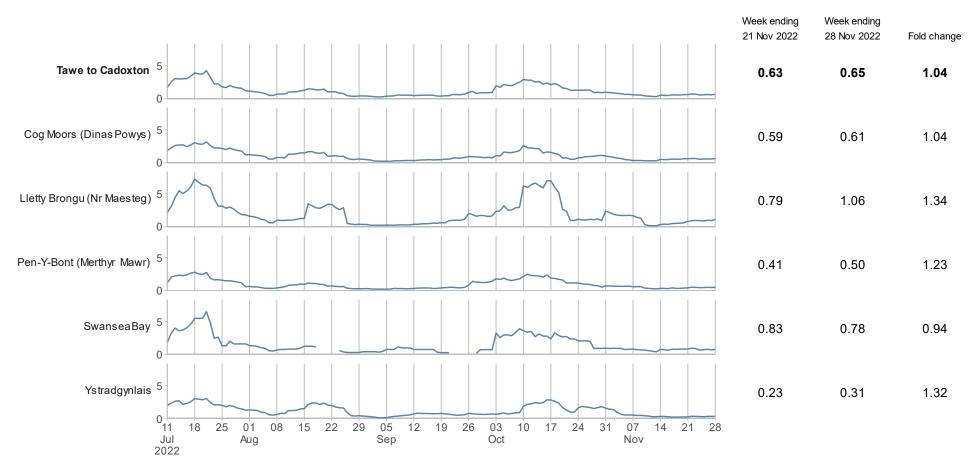


Figure 31 - Regional & Catchment trends and fold change. SARS-CoV-2 gc/day per 100k

### Region 10: Teifi and North Ceredigion

This section	is rel	evant for:
--------------	--------	------------

Hywel Dda University Health Board

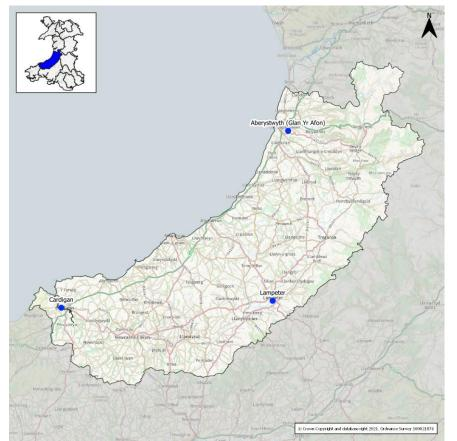


Figure 32 - Region 10 Map

#### **Region 10 situation report:**

- Wastewater signal in the region has been unstable, with both increases and decreases over the last four weeks. However, the overall signal change in that period is an increase.
- Compared with last week, the signal has decreased across the region.
- No indicators were triggered during the last reporting period.

**Ceredigion County Council** 

Pembrokeshire County Council Carmarthen County Council

• There was one sample missing from Cardigan and Lampeter.

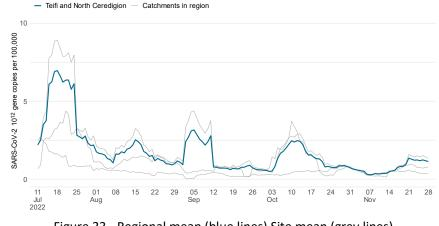


Figure 33 - Regional mean (blue lines) Site mean (grey lines) SARS-CoV-2 gc/day per 100k

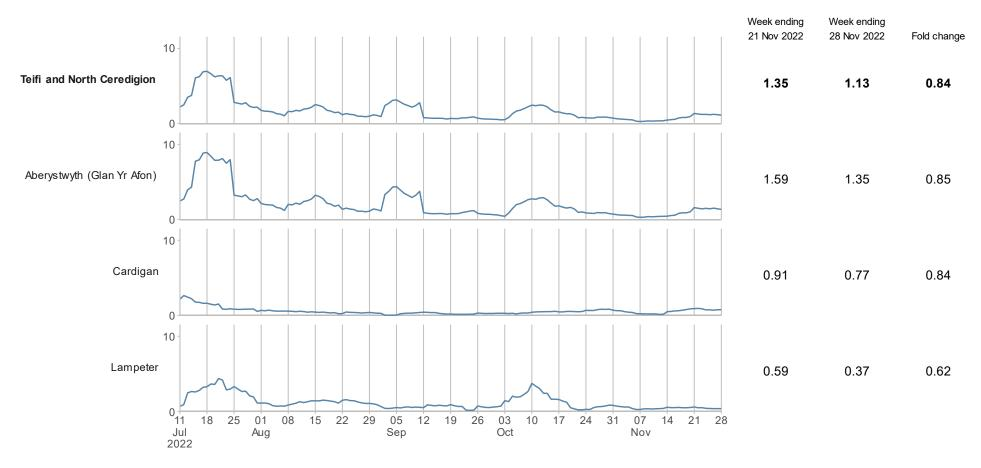


Figure 34 - Regional & Catchment trends and fold change. SARS-CoV-2 gc/day per 100k

# Region 11: Usk

### This section is relevant for:

Aneurin Bevan University Health Board Cwm Taf University Health Board Newport Monmouthshire Torfaen Powys County Council

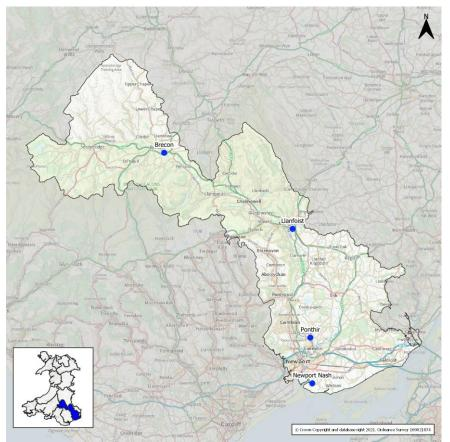


Figure 35 - Region 11 Map

#### **Region 11 situation report:**

- Wastewater signal in the region has been unstable, with both increases and decreases over the last four weeks. However, the overall signal change in that period is a decrease.
- Compared with last week, the signal has increased across the region. However, the signal decreased at Llanfoist.
- The Rapid Increase indicator was triggered at Ponthir during the last reporting period.
- There was one sample from Brecon with a SARS-CoV-2 concentration below the LOD. Also, there was one sample missing from each of the sites in the region. Access issues at Newport Nash between 20 September 18 October resulted in some missing samples causing a break in the series for that site.



Figure 36 - Regional mean (blue lines) Site mean (grey lines) SARS-CoV-2 gc/day per 100k

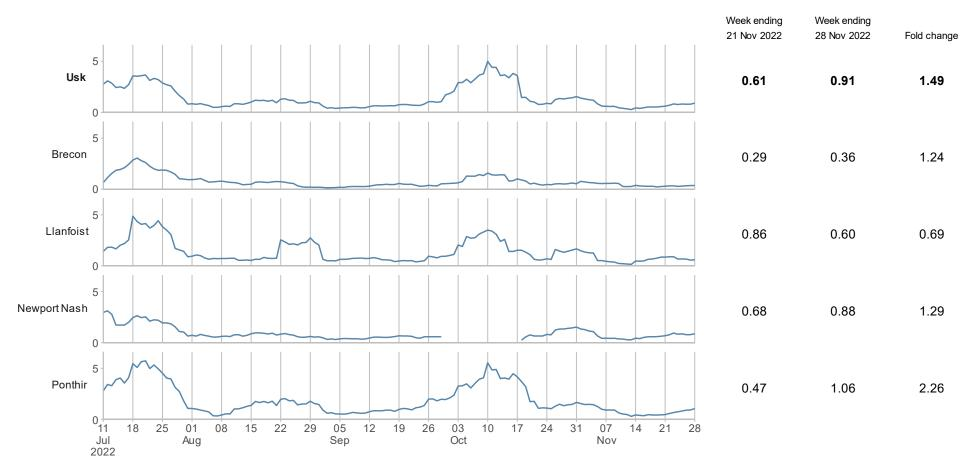


Figure 37 - Regional & Catchment trends and fold change. SARS-CoV-2 gc/day per 100k

## Region 12: Wye

This section is relevant for:

Powys Teaching Health Board Aneurin Bevan University Health Board Monmouthshire Powys

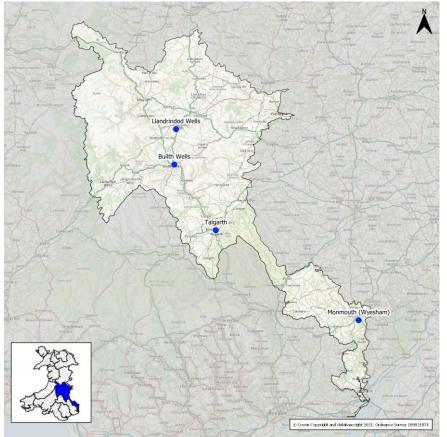


Figure 38 - Region 12 Map

#### **Region 12 situation report:**

- Wastewater signal in the region has been unstable, with both increases and decreases over the last four weeks. However, the overall signal change in that period is a decrease.
- Compared with last week, the signal has increased across the region. However, the signal decreased at Builth Wells and remained level at Talgarth.
- The Rapid Increase indicator was triggered at Monmouth (Wyesham) during the last reporting period. Also, the Increasing Signal Level indicator was triggered at Llandrindod Wells.
- There were two samples missing from Builth Wells and one sample missing from Llandrindod Wells, Monmouth (Wyesham) and Talgarth.

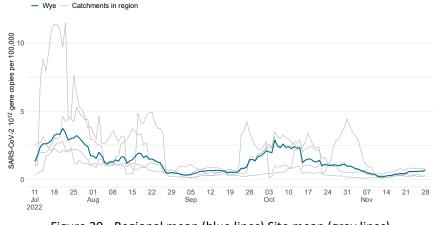


Figure 39 - Regional mean (blue lines) Site mean (grey lines) SARS-CoV-2 gc/day per 100k

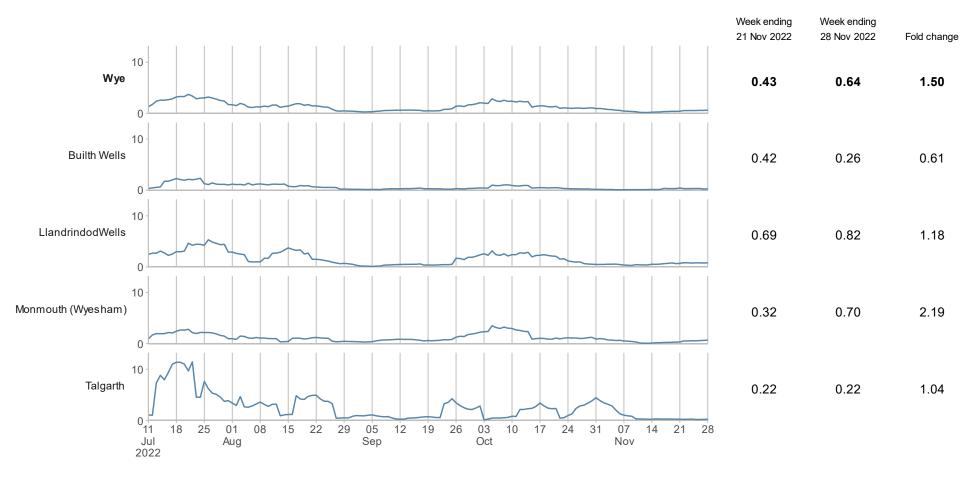


Figure 40 - Regional & Catchment trends and fold change. SARS-CoV-2 gc/day per 100k

### Region 13: Ynys Môn

This section is relevant for:

Betsi Cadwaladr University Health Board

Isle of Anglesey Council

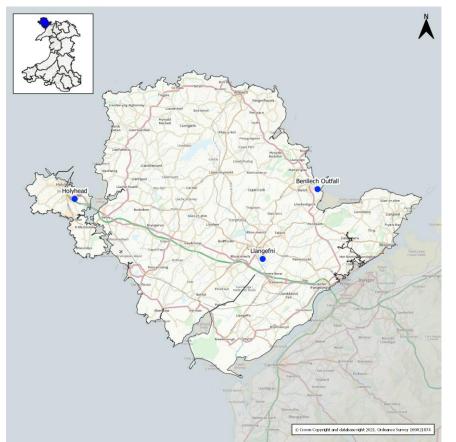


Figure 41 - Region 13 Map

#### **Region 13 situation report:**

- Wastewater signal in the region has been unstable, with both increases and decreases over the last four weeks. However, the overall signal change in that period is a decrease.
- Compared with last week, the signal has remained level across the region. However, the signal increased at Benllech Outfall and Llangefni.
- No indicators were triggered during the last reporting period.
- There was one sample from Holyhead and Llangefni with a SARS-CoV-2 concentration below the LOD.

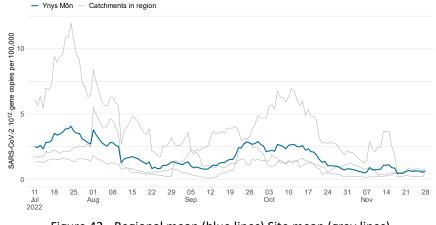


Figure 42 - Regional mean (blue lines) Site mean (grey lines) SARS-CoV-2 gc/day per 100k

#### Wastewater Monitoring in Wales – Weekly Report

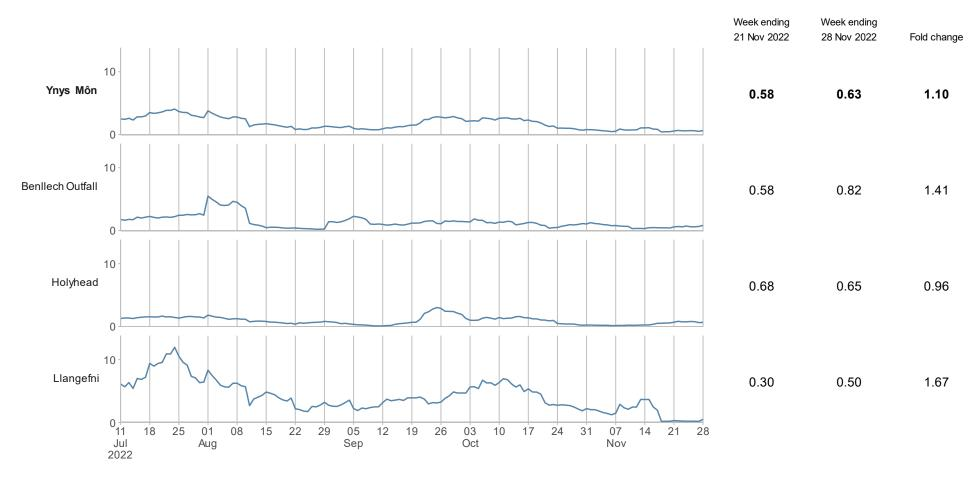


Figure 43 - Regional & Catchment trends and fold change. SARS-CoV-2 gc/day per 100k

### Region 14: Hafren Dyfrdwy

This section is relevant for:

**Powys Teaching Health Board** 

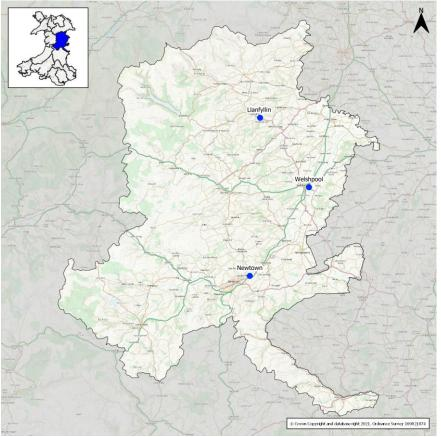
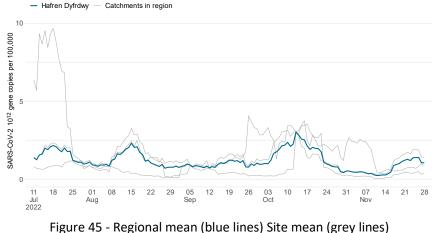


Figure 44 - Region 14 Map

Powys County Council

#### **Region 14 situation report:**

- Wastewater signal in the region has been unstable, with both increases and decreases over the last four weeks. However, the overall signal change in that period is an increase.
- Compared with last week, the signal has decreased across the region. However, the signal increased at Llanfyllin.
- No indicators were triggered during the last reporting period.
- There were two samples from Llanfyllin with a SARS-CoV-2 concentration below the LOD.



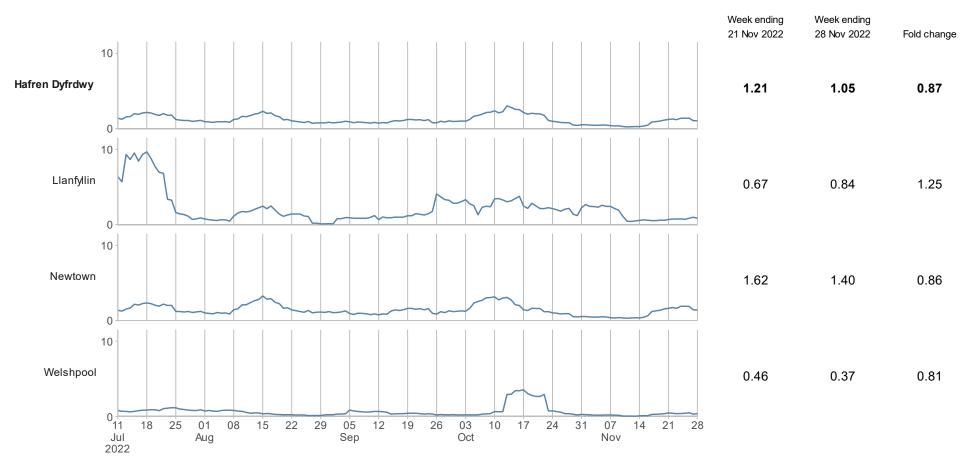


Figure 46 - Regional & Catchment trends and fold change. SARS-CoV-2 gc/day per 100k

# Appendix A – Data and Indicators

## Site Level Indicators

The following table provides site level detail on the catchment populations, indicators, normalised signal mean for the week relevant for this report and the type of sampling being undertaken (Composite, Spot or Mixed). Sites not currently monitored will have no data.

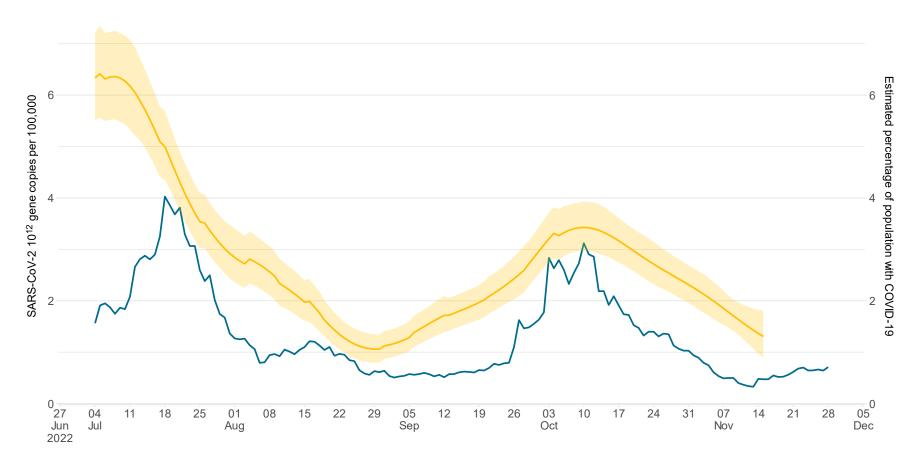
Table 2 - Site Level Indicators									
Site Name	Region	Catchment Population	High Signal Level	Rapid Increase	Increasing Signal Level	SARS-CoV-2 weekly mean, gc/day per 100k	Sampling Type	Successful Samples (Number / Total Samples)	
Garnswllt	Carmarthen Bay and the Gower	28,151	0	0	0	0.55	Composite	3/5	
Gowerton	Carmarthen Bay and the Gower	52,162	0	0	0	1.00	Composite	4/5	
Llanelli Coastal	Carmarthen Bay and the Gower	52,059	0	0	0	0.40	Composite	4/5	
Parc-Y-Splott	Carmarthen Bay and the Gower	17,308	0	0	0	0.59	Mixed	3/5	
Fishguard	Cleddau and Pembrokeshire Coastal Rivers	5,499	0	0	0	0.89	Composite	4/5	
Merlins Bridge	Cleddau and Pembrokeshire Coastal Rivers	15,366	0	1	0	2.82	Mixed	3/5	
Pembroke Dock	Cleddau and Pembrokeshire Coastal Rivers	16,726	0	0	0	0.56	Composite	3/5	
Tenby	Cleddau and Pembrokeshire Coastal Rivers	9,727	0	0	0	0.91	Composite	3/5	
Kinmel Bay	Clwyd	48,234	0	0	0	0.89	Spot	5/5	
Ruthin	Clwyd	5,041	0	1	0	0.29	Composite	5/5	
Betws-Y-Coed	Conwy	419	0	0	0	0.78	Composite	5/5	
Ganol	Conwy	67,101	0	0	0	1.12	Composite	4/5	
Bala	Dee	2,054	0	0	0	2.01	Composite	5/5	
Five Fords (Wrexham)	Dee	93,434	0	0	0	0.69	Composite	5/5	
Llanasa (Nr Prestatyn)	Dee	22,066	0	0	0	0.79	Mixed	5/5	

Site Name	Region	Catchment Population	High Signal Level	Rapid Increase	Increasing Signal Level	SARS-CoV-2 weekly mean, gc/day per 100k	Sampling Type	Successful Samples (Number / Total Samples)
Queensferry	Dee	29,503	0	0	0	1.04	Composite	5/5
Bangor Treborth	Llŷn and Eryri	25,945	0	0	0	0.56	Composite	5/5
Bethesda	Llŷn and Eryri	4,721	0	0	0	1.03	Composite	5/5
Porthmadog	Llŷn and Eryri	2,908	0	0	0	0.17	Composite	4/5
Pwllheli	Llŷn and Eryri	4,714	0	0	0	0.12	Composite	3/5
Dolgellau	Meirionnydd	2,431	0	0	0	0.19	Composite	4/5
Machynlleth	Meirionnydd	2,158	0	0	0	0.52	Composite	5/5
Tywyn	Meirionnydd	3,363	0	0	1	2.73	Composite	5/5
Cardiff Bay	South East Valleys	612,002	0	0	0	0.59	Mixed	4/5
Cilfynydd	South East Valleys	61,721	0	0	0	0.18	Composite	4/5
Cog Moors (Dinas Powys)	Tawe to Cadoxton	204,292	0	0	0	0.61	Composite	4/5
Lletty Brongu (Nr Maesteg)	Tawe to Cadoxton	19,375	0	0	0	1.06	Composite	4/5
Pen-Y-Bont (Merthyr Mawr)	Tawe to Cadoxton	118,106	0	0	0	0.50	Composite	4/5
Swansea Bay	Tawe to Cadoxton	168,225	0	0	0	0.78	Composite	4/5
Ystradgynlais	Tawe to Cadoxton	10,532	0	0	0	0.31	Composite	4/5
Aberystwyth (Glan Yr Afon)	Teifi and North Ceredigion	18,026	0	0	0	1.35	Composite	5/5
Cardigan	Teifi and North Ceredigion	4,509	0	0	0	0.77	Composite	4/5
Lampeter	Teifi and North Ceredigion	3,046	0	0	0	0.37	Composite	4/5
Brecon	Usk	8,172	0	0	0	0.36	Mixed	3/5
Llanfoist	Usk	14,830	0	0	0	0.60	Composite	4/5

Site Name	Region	Catchment Population	High Signal Level	Rapid Increase	Increasing Signal Level	SARS-CoV-2 weekly mean, gc/day per 100k	Sampling Type	Successful Samples (Number / Total Samples)
Newport Nash	Usk	164,985	0	0	0	0.88	Composite	4/5
Ponthir	Usk	91,460	0	1	0	1.06	Composite	4/5
Builth Wells	Wye	2,554	0	0	0	0.26	Composite	3/5
Llandrindod Wells	Wye	5,650	0	0	1	0.82	Composite	4/5
Monmouth (Wyesham)	Wye	10,817	0	1	0	0.70	Composite	4/5
Talgarth	Wye	1,508	0	0	0	0.22	Composite	4/5
Benllech Outfall	Ynys Môn	2,605	0	0	0	0.82	Composite	5/5
Holyhead	Ynys Môn	15,719	0	0	0	0.65	Composite	4/5
Llangefni	Ynys Môn	5,824	0	0	0	0.50	Composite	4/5
Llanfyllin	Hafren Dyfrdwy	629	0	0	0	0.84	Composite	3/5
Newtown	Hafren Dyfrdwy	10,184	0	0	0	1.40	Composite	5/5
Welshpool	Hafren Dyfrdwy	5,022	0	0	0	0.37	Composite	5/5

"-" Indicates where no data is available. This could be as a result of no samples being taken or missing metadata. "Mixed" is used to indicate the weekly mean is made up of both spot and composite samples.

## Appendix B – ONS COVID-19 Infection Survey



- SARS-CoV-2 10<sup>12</sup> gene copies per 100,000 (10-day rolling mean) - Estimated percentage of population with COVID-19 (with 95% CI)

Figure 47 – ONS CIS vs Wastewater National Mean (SARS-CoV-2 gc/day per 100k)

## Appendix C – Sewer Catchment Maps

The maps featured in this report may not be used or reproduced without permission from our relevant partners, Dŵr Cymru and Hafren Dyfrdwy.

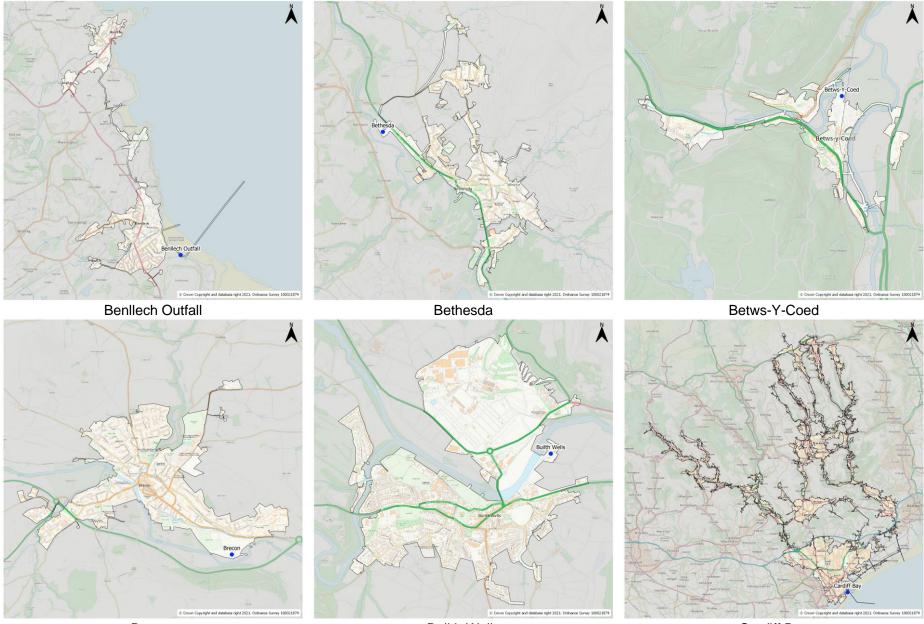
Maps are reproduced in alphabetical order and have been provided to give context to the physical sewer areas of the monitored wastewater catchments used in this report.



Aberystwyth (Glan Yr Afon)

Bala

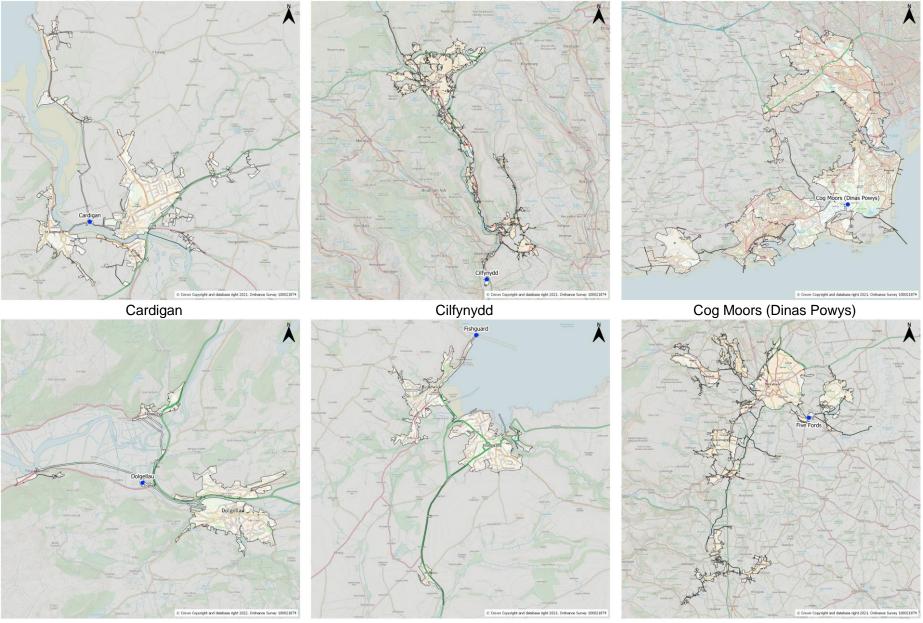
Bangor Treborth



Brecon

**Builth Wells** 

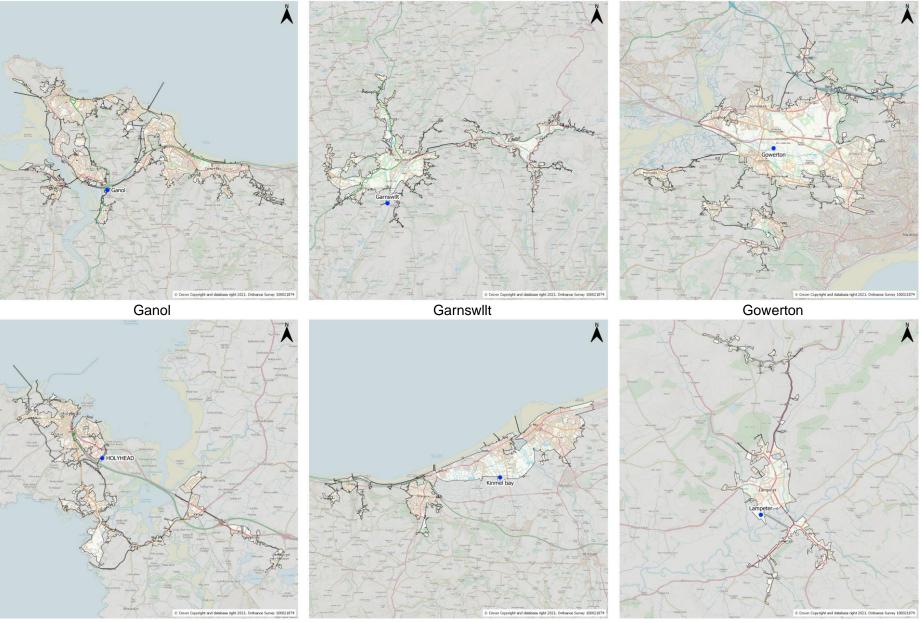
Cardiff Bay



Dolgellau

Fishguard

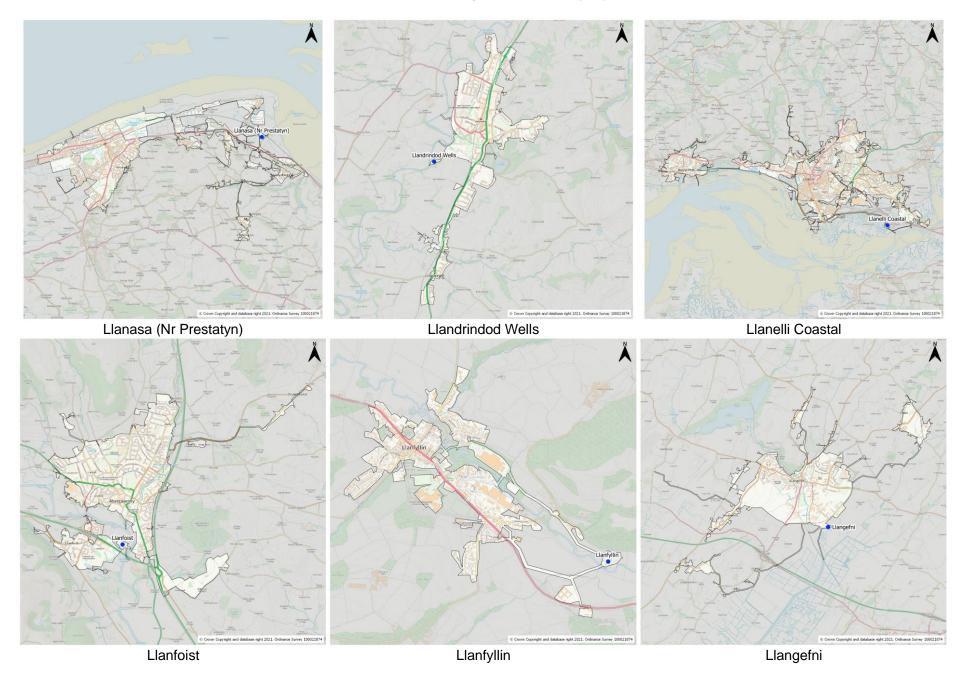
Five Fords (Wrexham)



Holyhead

Kinmel Bay

Lampeter





Monmouth (Wyesham)

Newport Nash

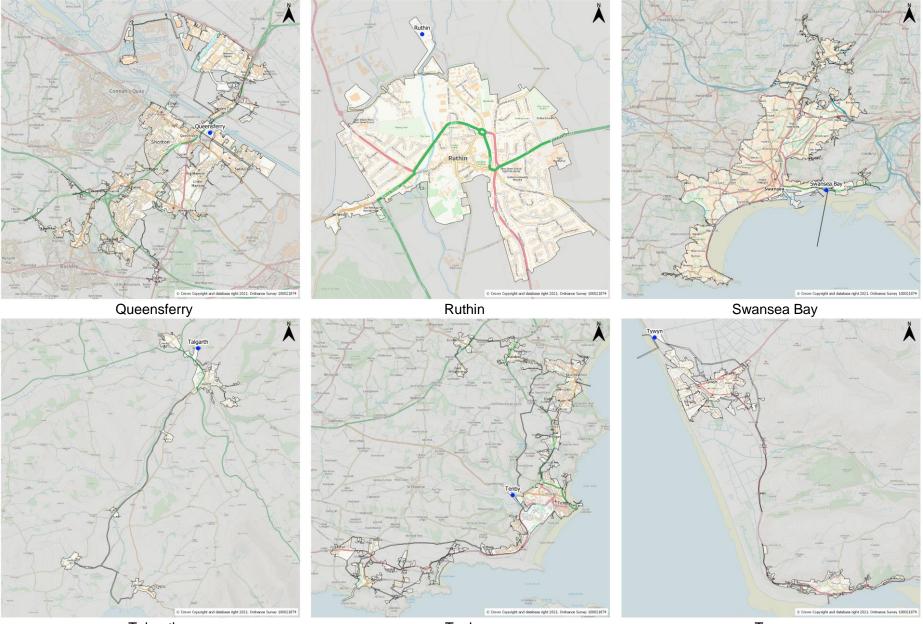
Newtown



Ponthir

Porthmadog

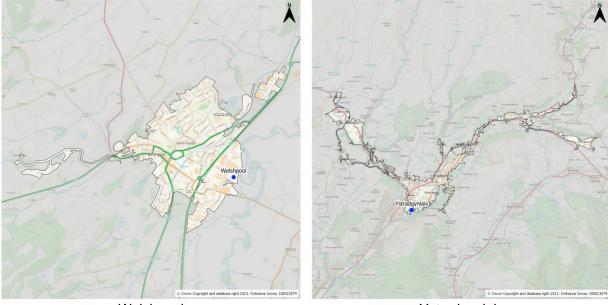
Pwllheli



Talgarth

Tenby

Tywyn



Welshpool

Ystradgynlais

# Acknowledgements

We acknowledge and thank the following organisations for their valuable contributions toward the programme and in the production of this report (alphabetical order):

#### **Bangor University**

Centre for Environmental Biotechnology

#### **Cardiff University**

School of Biosciences School of Mathematics Water Research Institute

Dŵr Cymru Welsh Water

Hafren Dyfrdwy

Iechyd Cyhoeddus Cymru / Public Health Wales

## Data Usage

You may use and re-use the information featured in this report (not including logos or mapping products) free of charge in any format or medium, under the terms of the Open Government Licence on the National Archive.

https://www.nationalarchives.gov.uk/doc/open-government-licence/

#### Welsh Government logo

The use of our logo is restricted and may not be used by other individuals or organisations without formal permission from us.

#### Other logos or brand identities

The use of logos or brand identities from other organisations or entities contained within this report must not be used by other individuals or organisations without formal permission from us.

#### Mapping products and images

The maps featured in this report may not be used or reproduced without permission from our relevant partners, Dŵr Cymru Welsh Water and Hafren Dyfrdwy.

Mapping products are produced under licence from the Ordnance Survey unless otherwise stated. © Crown Copyright and database right 2022. Ordnance Survey 100021874.

